KFRI Research Report No.491

ISSN 0970-8103

Assessment of crop damage by wild animals in Trichur District, Kerala.

E. A. Jayson

Kerala Forest Research Institute Peechi- 680 653, Kerala, India KFRI Research Report No.491

Assessment of crop damage by wild animals in Trichur District, Kerala

(FINAL REPORT OF THE RESEARCH PROJECT KFRI/552/08)

E. A. Jayson Department of wildlife

Kerala Forest Research Institute Peechi- 680 653, Kerala, India

December 2013

ABSTRACT OF THE PROJECT PROPOSAL

- 1. Project No. : KFRI/552/08
- 2. Title of Project : Assessment of crop damage by wild animals in Trichur District, Kerala.

:

3. Objectives

- 1. To assess and estimate the extent of crop damage by wild animals in the Trichur District.
- 2. To suggest suitable remedial measures to reduce and prevent the crop damage by wild animals.
- 4. Date of commencement : August 2008
- 5. Scheduled date of completion : March 2012
- 6. Funding agency : Plan Funds
- 7. Project Team
- Principal Investigator: Dr. E. A. JaysonAssociate Investigator: NilResearch Fellow: Suresh K. Govind8. Study area: Trichur District9. Duration of study: 3 Years10. Project budget: Rs. 8 Lakhs

CONTENTS

1.	INTRODUCTION		
	1.1	Review of literature	03
	1.2	Study area	08
		1.2.1. Location	08
		1.2.2. Climate	09
		1.2.3 Vegetation types	11
		1.2.4 Fauna	13
		1.2.5 Human settlements	15
2.	MET	HODOLOGY	16
	2.1.	Crop damage	16
	2.2.	Control measures	21
	2.3.	Conservation attitudes	23
3.	RES	26	
	3.1.	Crop damage	26
		3.1.1. Asian elephant	27
		3.1.2. Wild pig	33
		3.1.3. Indian crested porcupine	35
		3.1.4. Indian giant squirrel	37
		3.1.5. Indian pea fowl and other birds	42
		3.1.6. Other crop raiders	43
	3.2.	Control measures	51
	3.3.	Conservation attitudes	56
4.	DISC	CUSSION AND RECOMMENDATIONS	62
5.	ACK	KNOWLEDGEMENTS	64
6.	REF	ERENCES	65
7.	APP	ENDICES	80

ABSTRACT

A study on assessment of crop damage by wild animals was conducted in Thrissur District, Kerala, India, from April 2009 to March 2012. The objectives of the study were 1. To assess and estimate the extent of crop damage by wild animals in the Trichur District. 2. To suggest suitable remedial measures to reduce and prevent the crop damage by wild animals. Study area consisted of three Forest Divisions and nine Forest Ranges. Methods involved were collection of field data from quadrates, observational studies in the field, field trials of control measures, experimental trials to assess paddy loss, questionnaire survey and collection of data from the records of Kerala Forest Department. Field data was collected using quadrates (10 m x 10 m) taken randomly in the eight Forest Ranges. Crop damage was quantified. Enquires were also made among the farmers near the quadrates to confirm the species of crop raiding animals. Case studies were carried out for large herbivores, as they were not recorded from the quadrates. Observational studies were carried out on Indian giant squirrel to quantify the damage to coconuts. A field experiment was carried out at Chulannur, Thrissur to quantify the loss of paddy due to Indian peafowls.

Seven species of wild animals namely Asian elephant (*Elephas maximus*), wild pig (*Sus scrofa*), Indian crested porcupine (*Hystrix indica*), Indian giant squirrel (*Ratufa indica*), Indian peafowl (*Pavo cristatus*), bonnet macaque (*Macaca radiata*) and sambar (*Rusa unicolor*) were damaging the crops. During the study period, Asian elephant did the highest damage (Rs. 17,35,625/- per annum), followed by wild pig (Rs. 3,736/- per ha per annum) and Indian crested porcupine (Rs. 615.47/- per ha per annum). The damage occurred in the immediate fringe areas of the forest (n=9) and up to 100 m from the forest boundary (n=9). The seasonality of elephant raids is found to be coinciding with the period of crop ripening. Wild pig was distributed in all the Forest Ranges and was active in the cultivated land throughout the year. It fed on coconuts (n=296) followed by plantains (n=33) and tubers. Indian crested porcupine consumed coconuts (n=150) and debarked the basal portion of the coconut trees and this damage was highest in Vellikulangara Forest Range.

Feeding of Indian giant squirrel on coconut is reported for the first time and this behaviour was recorded in the Forest Ranges adjacent to Wildlife Sanctuaries. Highest damage was documented in the Peechi Forest Range (Rs. 3,528/- per annum), followed by Machad (Rs.

3,009/- per annum) and Palapilly (Rs. 205/- per annum). Mean economic loss per annum was estimated as Rs. 2,247/-. Though the availability of food within the forest was sufficient, coconut trees in the forest fringes lured this species to coconut plantations. The mode of consumption of coconut was by making a hole into the endocarp after removing the mesocarp. The opening had a circumference in the range of 19 ± 4 cm (n=150). Consumption of coconuts was highest in the Peechi Forest Range (4.6 ± 2.2 nuts/tree/month) followed by Machad (2 ± 1.02 nuts/tree/month) and Palappilly (0.46 ± 0.44 nuts/tree/month) Forest Ranges. Indian peafowl did extensive damage on the paddy near the Chulannur Peafowl Sanctuary. Loss of paddy was estimated as Rs. 16,615.45/- per ha. The species preferred paddy followed by vegetables and its presence in the crop field was reported only from Wadakkencherry Forest Range. Consumption of paddy (1466.5±247.31 kg/ha) reached high near the Sanctuary area.

Solar electric fence is a good control measure for all herbivores, if it is properly maintained. Yellow-coloured plastic sheet is an innovative control measure for the frequent crop raiders like wild pig, Indian crested porcupine and sambar. Efficacy of the chilli-rope and chillibrick were evaluated, which were already proved successful in African conditions. Chilli-rope is found to be an effective short term remedial measure to prevent elephants from entering crop fields in the tropical monsoon condition. Burning of chilli-brick was not an effective control measure due to the unexpected encounter of elephants in the crop field. Marginal farmers are facing severe economic loss due to crop damage by wild animals in the District. Asian elephants did the crop damage in different grama panchayaths namely Athirapilly (51.2%), Kodassery (18.4%), Panacherry (11.7%), Varandharapilly (10.6%) and Puthur (7.9%). Wild pig was rampant in the crop fields and the raiding of crops was reported high in different grama panchayaths. Highest crop damage by Indian crested porcupine was recorded from Mattathur grama panchayath (34%), followed by Kondazhy (23%), Erumapetty (21%) and Kodassery (17%) grama panchayaths.

As the market price of the rubber increased, farmers were trying to cultivate even in the remote areas with rubber, intermixed with plantains. This has put considerable pressure on wild areas lying adjacent to forest and the tendency to encroach the forest land was severe. This trend is triggering increased human-elephant interaction in the District.

1. INTRODUCTION

Human-wildlife conflict (HWC) is creating growing concern in the Western Ghats of Kerala as in other parts of the country and in other countries. Human-wildlife conflict is attracting greater attention in recent days due to the straying of wild elephants to crop fields and human casualties due to leopards and elephants. Agriculture crop damage by wild animals, injury and human casualties caused by them are considered as human–wildlife conflict for the purpose of this study. Human-wildlife conflict has been investigated in Kerala by the scientists of KFRI earlier. Mitigation measures, which are developed in other countries, need to be evaluated in the local conditions and new methods to be developed, which will be appropriate for local environmental and social conditions.

The forest in Kerala is extremely fragmented due to settlements and agriculture. Crop damage by wild animals in agricultural fields, adjoining the forest areas is severe. This is primarily due to the straying of wild animals such as wild pig, Asian elephant, Indian porcupine and deer from the forest to the homesteads and plantations. Consequent to this, conflict between wild animals and farmers in the fringe areas of the forests and protected areas are rising. Wild animals are protected against poaching. Census figures show that, majority of these animals are stable or growing in number over the years. Especially the population of sambar, wild pig and elephant is growing. In addition to these, past activities like, large-scale conversion of forests into monoculture plantations of teak and eucalyptus, shifting cultivation, hydroelectric projects and organised encroachments reduced the accessible habitat of wild animals in Kerala. This scenario is leading to human - wildlife conflict in several places. In order to ameliorate the deteriorating situation, Forest Department pay compensation for crop damage, cattle lifting and human casualties.

Wild animals in Kerala destroyed forty five species of crops and most important among them were paddy (*Oryza sativa*), coconut palm (*Cocos nucifera*), plantains (*Musa* sp.), cassava (*Manihot esculenta*), areca nut (*Areca catechu*), coffee (*Coffea arabica*), oil palm (*Elaeis guineensis*), pepper (*Piper nigrum*), jack tree (*Artocarpus heterophyllus*), mulberry (*Morus alba*) and mango (*Mangifera indica*) (Jayson and Veeramani, 1995). The main animals involved in crop damage were elephant (*Elephas maximus*), gaur (*Bos gaurus*), sambar (*Rusa unicolor*), wild pig (*Sus scrofa*), bonnet macaque (*Macaca radiata*), common langur (*Presbytis entellus*), blacknaped hare (*Lepus nigricollis*) and pea fowl (*Pavo cristatus*). Among these, elephant and wild pig did highest damage. Of the total compensation claimed by the farmers only 8.2 % was sanctioned by the Kerala Forest Department (Jayson, 1999).

1

For managing the human - wildlife conflict, scientific data is essential from all over the State in detail. Human-wildlife conflict is creating an adverse impact on the conservation activities in several fringe areas of the forest and this is adversely affecting the conservation of biodiversity. Previous studies in the Institute showed that the crop damage is largely affecting the marginal farmers (Veeramani *et al.*, 2004). Being the pioneers in this field in Kerala, past efforts were focused on the issues of human-wildlife conflict in the Wayanad wildlife sanctuary (Easa and Sankar, 2001), Peppara wildlife sanctuary (Jayson and Christopher 2008) and in the Idukki District (Veeramani *et al.*, 2004). Detailed and site specific studies are required to formulate integrated management strategies for mitigating human-wildlife conflict in the State. This study to estimate crop damage by wild animals in the Trichur District is carried out with this background.

Human-wildlife conflict occurs "when the needs and behaviour of wildlife impact negatively on the goals of humans, or when the goals of humans negatively impact the needs of wildlife" (IUCN World Parks Congress Recommendation). This global issue is worsened when the local people feel that, the needs or values of wildlife are given priority over their own needs. The negative interactions may result (a) crop damage by wild animals, (b) cattlelifting, (c) human casualties and (d) household damage (Conover, 2002). The expansion of human population, land area conversion, encroachment, developmental activities near the marginal areas and fragmentation of the forest habitat are the main causes for increasing human-wildlife conflicts (Romanach et al., 2007; Sharma et al., 2011). Co-existence between humans and wildlife is inevitable for enhancing the survival of wildlife species in the forest habitat (Madden, 2004). As the wildlife species do easily habituate to the traditional control measures to prevent their encounter in the human habitations, practising of innovative methods will minimize the occurrence of negative interactions (Jorgenson et al., 1978; Tuyttens and Macdonald, 2000; Woodroffe and Frank, 2005). Immediate verification of damage and compensation schemes with strong institutional support will reduce the severity (Nyhus et al., 2003). Education and information in general can improve the tolerance among the local people, which decrease the frequency of conflicts (Sutherland, 2000; Mishra et al., 2003). Human-wildlife conflict is attracting greater attention in recent years in Kerala, due to the frequent encounter of wild animals in the crop fields incurring huge economic loss to the marginal farmers. Even though information on human-wildlife conflict is available at the State level, area specific information is lacking. Site specific data is a must for any management intervention. Mitigation measures to prevent crop damage were also evaluated in this study.

The objectives of the study were 1. To assess and estimate the extent of crop damage by wild animals in the Trichur District. 2. To suggest suitable remedial measures to reduce and prevent the crop damage by wild animals.

1.1. Review of literature

1.1.1. Crop damage

Numerous studies were conducted outside the country on crop damage by elephants. Crop damage is found to be linked with cropping pattern and location of the agricultural field. Several studies have been conducted on human-wildlife conflict and its impact on agriculture (Dublin and Hoare, 2004; Anthony *et al.*, 2010). They reported that, large mammals such as elephant, tiger, wild boar and monkeys often come into conflict with people by destroying agricultural crops and even killing people, thus providing a deterrent to conservation efforts. O'Connell-Rodwell *et al.* (2000) studied the economic impacts of elephants and tested the efficiency of methods to mitigate human-wildlife conflict where the study revealed that electric fence reduced the crop damage by elephants, but deterrent efforts helped to improve the relationships between community-based methods for deterring the elephants from crop field in Zimbabwe and the study revealed that individual experimental methods were more effective than current traditional methods. Different methods used to reduce the crop damage by wild animals were also evaluated and they suggested an integrated, community-based and low-tech approach to mitigate human-elephant conflict.

Zhang and Wang (2003) studied the impact of Asian elephant on the rural agricultural economy. Attempts were made to reduce the conflict by building artificial salt ponds in the forest and digging trenches to protect farmland and to improve governmental compensation. Parker and Osborn (2006) assessed the palatability of chilly plant for elephants and economic returns of the farmers in Zimbabwe. The results revealed that the chilly was less palatable to wildlife and it was an economically viable crop to grow in this region. Kioko *et al.* (2008) assessed the performance of electric fence as a barrier against the crop raiding elephants in Kenya. Location of the fences in relation to the landscape factors, maintenance of the effective non-electrified fences and proximity of the fences to the areas of high elephant concentration were stated as significant determinants. Osei-Owusu and Bakker (2008) introduced the chilly-dung brick for deterring the elephants from cultivatable land areas in

Africa. The noxious smell formed by burning of dried chilly-dung brick irritated the elephants and prevented its entry into crop field, when it was burned near the farm. Rood *et al.* (2008) found that intermediate habitat fragmentation did not create any elephant movement from their natural ranges but secondary forests and agricultural areas near to the primary forest provided suitable habitat for elephants. The availability of resources itself was not an observation tool for the distribution of elephants, but it was accompanied with historic ranges and movements.

Schley *et al.* (2003 & 2008) reviewed the diet of wild pig in Western Europe, paying particular attention to the consumption of agricultural crops and it was implicated on the basis of crop damage. Vegetable food was more selective than animal food for diet and the dependence of energy-rich plant material led to significant agricultural damage. The study on the patterns of crop damage by wild boar revealed that permanent grassland was damaged more frequently than annual crop, but seasonal damage was based on the type of crops cultivated. Geisser *et al.* (2004) reviewed the efficiency of remedial measures like hunting, feeding and fencing to reduce the crop damage by wild boar. The result showed that hunting obviously reduced the conflict between humans and wild boar. New harvest models to be introduced among the local hunting teams were also suggested.

Vercauteren *et al.* (2006) conducted a management study on White-tailed deer (*Odocoileus virginianus*). The study covered mainly on crop damage, automobile and aviation collisions, disease transmission, environmental degradation and destruction of ornamental plantations. Efficiency of exclusionary fences was tested and improvements in fence technology were also suggested in the study. Crop raiding by wild boar (*Sus scrofa*) is found to be severe in other countries also (Geisser and Reyer, 2004; Wang *et al.*, 2006; Schley *et al.*, 2008; Cai *et al.*, 2008; Amici *et al.*, 2011) as in India (Sekhar, 1998). Indian crested Porcupine (*Hystrix indica*) is also a crop raider next to elephants and wild boar. It makes severe damage to traditional as well as non-traditional crops (Hafeez *et al.*, 2012), fruit orchads and vegetables (Alkon and Saltz., 1985).

The damage by deer is a general problem. Damages include crop loss, automobile collisions (Vercauteren *et al.*, 2006) and destruction to ornamental gardening (Nolte, 1998). Browsing, bark stripping and fraying are the damages to the crops made by deer (Gill, 1992). In order to prevent the entry of deer into the farmlands, deer guards and bump gates, Big Game Repellent-Powder (BGR) and Deer Stopper (DST) (Nolte, 1998) was adopted in other countries.

Crop damage by primates is yet another burgeoning issue to common man. Across Asia primates, especially macaques tend to be the habitual crop raider (Hill, 1997; Pienkowski *et al.*, 1998; Twehevo *et al.*, 2005; Marchal and Hill, 2009; Smith *et al.*, 2010). Comparing the severity of crop damage with other countries, we have only minor loss caused by *Macaca radiata*. Government pay compensation for damages caused by wild animals. But compensating pastoralists and farmers will have a negative impact in the near future (Bulte and Rondeau, 2005). Again, inadequate remuneration, processing delays and corruption are the key problems related to compensation (Ogra and Badola, 2008).

1.1.2. National

Studies on crop damage by Asian elephants were carried out in India also. Elephants forage more on cultivated crops which has additional nutritive value than wild crops and the high level of crop raiding by male elephants is a consequence of its 'high-risk, high-gain' strategy (Sukumar, 1991). In Rajaji National Park, the adult males that raids crops had large home ranges and elephants raid crops after dawn and get back to their forest before dawn (Williams *et al.*, 2001; Joshi and Singh, 2007). The seasonality of elephant raids is found to be coinciding with the period of crop ripening (Roy *et al.*, 2009; Gubbi, 2012). Studies conducted in Peppara Wildlife sanctuary showed that substantial amount of crop was damaged as compared to what was consumed by wild animals (Jayson *et al.*, 2008). Prasad *et al.*, (2011) reported GIS based spatial prediction model for human-elephant conflicts. Short term mitigation measures showed superior efficacy against habitual raiders, for eg. slippery bed (Kannan, 2007) and chilli-based repellents (Chelliah *et al.*, 2010).

Nigam (2002) mentioned the levels of damage caused by a small group of elephant in Jharkhand as the habitat degradation led to human-wildlife conflict. Prasad and Reddy (2002) reported suggestions to alleviate human-elephant conflict, when elephants were returned to the areas of former habitat. Chelliah *et al.* (2010) analyzed the efficiency of chilly-tobacco rope against the crop raiding elephants in Karnataka and it was proved that the method was significantly better in low-rainfall seasons than medium and high-rainfall regimes. Chauhan *et al.* (2009) investigated the agricultural crop depredation and attacks on humans by wild pig in 5 States in India. A total of 309 human deaths and injury cases were reported in these States in which highest number of casualties occurred in the month of November and the people developed antagonistic attitudes towards the wild pigs which adversely affected the conservation efforts.

Srivastava (2000) conducted a study on the consumption of 19 varieties of sugarcane by Indian crested porcupine in Lucknow, Uttar Pradesh. The result revealed that 31.68 % of damage was done to the clumps and in damaged clumps, 49.76 % of internode was eaten up by porcupines. Damaged canes suffered weight loss of 30 % on an average. Different climatic zones with complex tropical patterns and crop practices were the main cause for increasing the vertebrate pests. Chakravarthy et al. (2006) revealed that Indian crested porcupine became pest on crops due to degradation and fragmentation of forest habitat. Mode of its attack on different crop species was studied and they introduced a method to mitigate the crop damage by encasing the seedlings of coconut and areca nut with porcelain pipes. Smearing the seedlings as well as adult palms with coal tar was also examined for preventing the debarking behavior. Thyagaraj et al. (2006) reported the consumption of fallen coconut and areca nut and debarking behavior of palm by Indian crested porcupine. Seedlings of the mature coconut palm (less than two years old) were preferred for consumption. Different varieties of plant species damaged by porcupine were also mentioned in the study. Debarking was the major damage in forest nurseries of Rajasthan and coconut palms in Karnataka (Chakravarthy et al., 2006). According to Thyagaraj et al., (2006) coconut and areca nut palms less than 20 years are more prone to damage. Srivasthava (2000) reported sugar cane damage from the farm of Indian Institute of Sugarcane Research.

1.1.3. Studies from Kerala

Number of studies on human-wildlife conflict were conducted in KFRI (Jayson, 1999). One study covered the whole State of Kerala and other studies were in the Peppara Wildlife Sanctuary and Wayanad Wildlife Sanctuary. Several incidence of crop damage were not reported to the forest offices by the cultivators as no compensation was offered for the damage by wild boar. At Marayur Range, crop damage by gaur was noticed but it was absent in other areas. Highest crop damage were recorded from the forest ranges under the Northern Circle (30 %) followed by Southern Circle (28%). The crops which are more vulnerable to the attack of wild animals were coconut, pineapple (*Ananas comosus*), sweet potato (*Ipomaea batatas*), tapioca, colacasia, beans and plantain.

In Marayur Range, elephant did the maximum damage followed by gaur, sambar, wild boar etc. These animals were recorded as destructive to mulberry, plantains, paddy followed by sugar cane (*Saccharum officiniarum*). In Peppara Wildlife Sanctuary, five species of animals were recorded as destructive to 17 crops. But wild boar did the most damage followed by elephant and Blacknaped hare. The crops vulnerable to the attack of

wild animals were tapioca, cassava, paddy and plantain. Tapioca is a crop which is highly affected by the wild animals. Awareness about crop damage compensation is very low and those, who are aware about compensation, lose their interest due to the formalities and long process involved in obtaining payment. In Wayanad Wildlife Sanctuary, elephants did damage to a total of 97 species of plants belonging to 34 families. Studies on food availability indicated that low grass biomass in areas surrounding the settlements, increased elephant population and local over abundance result in habitat degradation leading to crop raiding. The movement of people during the day time forces the elephants to confine themselves to smaller undisturbed patches and put them under stress and strain.

For controlling the crop damage, 15 indigenous methods had been identified. They are watch and ward, line fence with different materials, sound from metallic parts, fire, dogs, stone wall, bar soap, bamboo fence, bush fence, reed line, cracker line, cable, kerosene, plastic bags and cloths. Human dummies, areca nut sheaths and different types of traps like mouse trap, pit trap, deadfall trap, tree trap and pellet bow are used in many areas. Trenches and stone walls are employed in many parts of Kerala to keep away the wild animals from settlements and agriculture. In order to reduce the animosity towards wild animals, solar electric fence using the energizer is used and very effective. Experiment of solar electric fence showed effectiveness in preventing the intrusion of elephants and other larger animals. Yet, it is not effective against wild pigs and other smaller animals. Technical problems, high rainfall and rapid regeneration of under growth altogether demand high maintenance for adequate functioning. Continuous co-operation of the inhabitants is also essential for keeping the fence in an effective condition. Veeramani et al. (2004) studied the socio-economic status of cultivators and their interface with wild animals in Marayur Forest Range, Kerala. In Kerala, washing soap was found to be a good short term control measure at Marayur against Sambar (Jayson, 1999). Indian giant squirrel (Ratufa indica) causing damage to coconut plantations in Kerala were also recorded (Govind and Jayson, 2011). In South Asia and Kerala crop guarding, shouting, fire, repellents like chilli rope, vehicle patrols, physical barriers like wire fences, log and stone walls, ditches, biological fences like agave, cacti and psychological fence like electric fence are the protective methods used to mitigate the humanwildlife conflict (Veeramani et al., 2004; Fernando et al., 2008).

1.2. STUDY AREA

1.2.1. Location

The study was carried out in Thrissur District, Kerala, India. Thrissur District $(10^0 46^{\circ})$ to $10^0 7^{\circ}$ N and $75^0 57^{\circ}$ to $76^0 55^{\circ}$ E) is the central part of Kerala State, spanning an area of about 3,032 sq. km (Fig.1). The District has a tropical humid climate and plentiful seasonal rainfall. Different varieties of soil namely laterite, sandy loam, alluvial, clayey and black are found. Presently, the effective forest area in Kerala State is around 9400 km². The study area is comprised of 11 Forest Ranges within 3 Forest Divisions namely, Thrissur (210.64 km²), Chalakudy (279.71 km²) and Vazhachal (413.94 km²) and 2 Wildlife Sanctuaries (210 km²) and 1 Peafowl Sanctuary (3.44 km²). The forest area include different vegetation types namely moist deciduous, evergreen and semi-evergreen, grassland and forest plantation. Asian elephant, wild pig, porcupine, sambar, leopard, wild dog and Indian giant squirrel are the major animals found in the forests. Agriculture is the main livelihood in the forest fringes. Coconut (*Cocos nucifera*), rubber (*Hevea brasiliensis*), paddy (*Oryza sativa*) and plantain (*Musa paradisiaca*) are the major cash crops cultivated by the farmers.

1.2.2. Protected areas of Thrissur District

Thrissur District is having three Wildlife Sanctuaries namely Peechi-Vazhani and Chimmony and one Peafowl Sanctuary at Chulannur, which is in the border region of Thrissur and Palghat Districts (Fig. 1).

Peechi-Vazhani Wildlife Sanctuary

This sanctuary was established in 1958 with an extent of 125 km². It lies between 10^{0} 28' - 10^{0} 38' N and 76^{0} 18' - 76^{0} 28' E, in which the terrain has varying elevation from 45 to 900 m. The area includes two reservoirs namely Peechi and Vazhani, having an area of 12.95 km² and 1.843 km² respectively. The forest areas of the Sanctuary are connected with Palappilly Forest Range, Nelliampathy Reserves and Chimmony Wildlife Sanctuary. The NH-47 (from Ernakulam to Coimbatore) stopped the free movement of animals from Peechi and Vazhani forests. The vegetation is dominated by the tropical moist deciduous forest and semi-evergreen forests, which are confined to the upper region.

Chimmony Wildlife Sanctuary

It lies within the geographical extremes of latitudes $10^0 22' - 10^0 26'$ N and longitudes $76^0 31' - 76^0 39'$ E on the western slopes of Nelliampathy forests. The reservoir

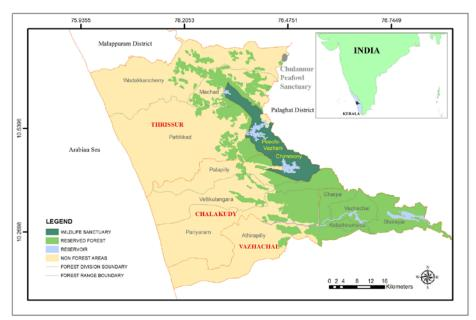


Fig. 1. Intensive study area, Thrissur District, central Kerala, India.

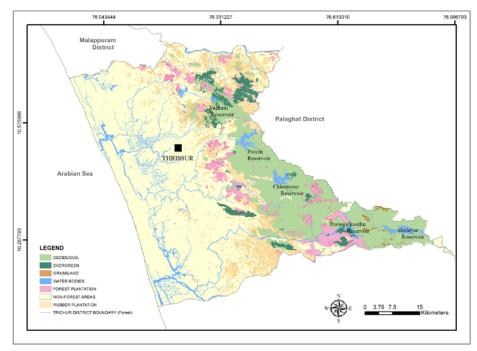


Fig. 2. Vegetation map of Thrissur District.

occupies 5.68 % of the total area of this Sanctuary (85.067 km²) and the elevation of the terrain varies from 350 m to 750 m above msl. The vegetation includes tropical wet evergreen forests at higher altitude, semi-evergreen forests and moist deciduous forests. The Sanctuary is connected with Parambikulam and Peechi-Vazhani Wildlife Sanctuary where the status and habitat utilization of larger mammals in the area is very high.

Chulannur Peafowl Sanctuary

Chulannur Peafowl Sanctuary (10⁰ 42' 51.9" N & 76⁰ 28' 21.05" E) is located near Thiruvillamala and it consists of 342 hectares of vested forests spread over in the districts of Thrissur and Palakkad. The area was declared as a sanctuary in 2007, for ensuring the longterm protection of Peafowl. In 2008, it was renamed as "Chulannur Peafowl Sanctuary" dedicated to the memory of Sri. K.K. Neelakantan, a famous ornithologist of Kerala and the author of the book entitled, "Keralathile Pakshikal", who hailed from Kavassery near the Sanctuary. The deciduous forests of the sanctuary with open patches and rocky areas offer an ideal habitat for peafowl. A sizeable population of peafowl occurring in these forests offers scope for effective long term conservation of the species. It also supports a rich variety of other species of birds.

1.2.3. Climate

The District fall in the tropical zone. Moderate rainfall and humid atmosphere is found for the major part of the year. Comparison of the rainfall and temperature shows that the driest period extends for nearly four months, which starts from December and ends by March/April. The high rainfall supports a wide range of vegetation types (Fig. 3,4 and 5).

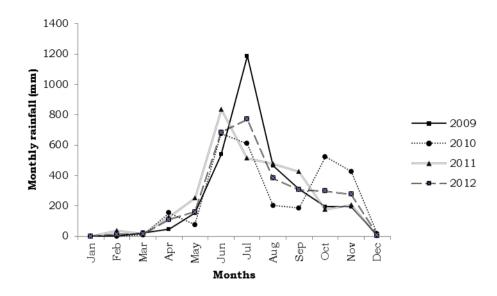


Fig. 3. Monthly rainfall (mm) in Thrissur District, Kerala (Source - KFRI, Peechi)

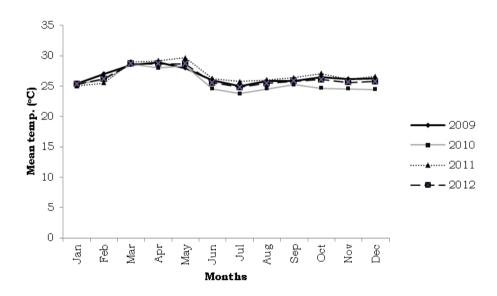


Fig. 4. Mean temperature (°C) in Thrissur District, Kerala (Source - KFRI, Peechi)

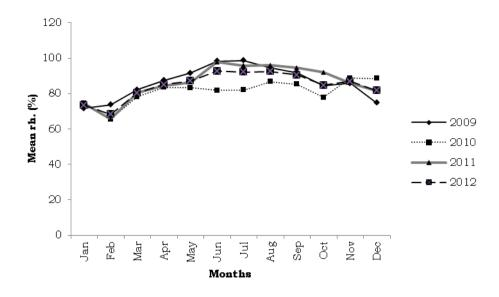


Fig. 5. Mean relative humidity (%) in Thrissur District, Kerala (Source - KFRI, Peechi)

1.2.4. Vegetation types

Based on the Revised Forest Types of India by Champion and Seth (1968), the following type of forests are seen in Thrissur District and they are

- 1. Tropical Wet evergreen forests
- 2. Tropical semi-evergreen forests
- 3. Tropical moist deciduous forests
- 4. Plantations

Floristic Composition

Common tree species in the District are Albizzia odoratissima, Alstonia scholaris, Bombax malabaricum, Grewia tiliifolia, Miliusa tomentosa, Terminalia crenulata, Xylia xylocarpa, Palaquium ellipticum, Cullenia exarillata, Mesua ferrea, Vateria indica, Calophyllum, Lophopetalum wightianum, Holigarna ferruginea, Artocarpus heterophyllus, Dysoxylum malabaricum, Calophyllum polyanthum, Dysoxylum malabaricum, Myristica dactyloides, Vateria indica, Dipterocarpus indicus, Kingiodendron pinnatum, Pterygota alata, Gymnacranthera canarica, Mangifera indica, Ormosia travancorica, Meliosma simplicifolia, Hydnocarpus macrocarpus, Myristica dactyloides, Bhesa indica, Aglaia lawii, Neloamarkia cadamba (Anthocephalus cadamba), Semecarpus travancorica, Vepris bilocularis, Melicope lunu-ankenda, Drypetes elata, Canarium strictum, Toona ciliata, Carallia brachiata, Polyalthia fragrans, Elaeocarpus tuberculatus, Elaeocarpus glandulosus, Garcinia morella, Humboldtia vahliana, Holigarna grahamii, Atuna travancorica, Euphoria longan, Vepris bilocularis, Hydnocarpus pentandra, Litsea coriacea, Aporusa lindleyana, Knema attenuata, Walsura trijuga, Vernonia arborea, Bridelia retusa, Careya arborea, Cassia fistula, etc. Acacia sinuata, Caesalpinia bonducella, Ardisia pauciflora, Symplocos laurina, Litsea floribunda, Litsea bourdillonii, Aporusa acuminata, Glochidion ellipticum, Clausena indica, Atalantia racemosa, Agrostistachys borneensis, Phoebe lanceolata, Drypetes oblongifolia, Callicarpa tomentosa, Ixora arborea, Xanthophyllum arnottianum, Blepharistemma serratum, Orophea uniflora, Alangium salvifolium, Glochidion zeylanicum, Meiogyne ramarowii, Hunteria zeylanica, Isonandra Ianceolata, Symplocos macrocarpa etc. The under growth consists of Amomum muricatum, Glycosmis pentaphylla, Laportea crenulata, Thottea siliquosa, Schumannianthus virgatus, Pellionia heyneana etc. The common climbers are Caesalpinia cucullata, Entada rheedei, Ventelago bombaiensis, Ancistorcladus heyneanus, Bauhinia phoenicea, Chilocarpus denudatus, Derris brevipes, Artabotrys zeyleanicus, etc.

Riparian Forests

The riparian vegetation along the Chalakudy river system offers a unique ecosystem. Further, it serves as a link between the varied habitats at lower and higher elevations. Healthy riparian zones maintain the channel form and serve as important filters of light, nutrient and sediment which provide habitats for fish and other riverine organisms, function as corridors for their movement, control river temperatures and maintain bank stability. The riparian forests of the Chalakudy River have revealed the existence of a thick riparian vegetation of more than 10 m width for a distance of 10.5 km downstream from Poringalkuthu, covering an area of 58.5 hectares. Out of this, 26.4 hectares lie within the Vazhachal area, including three large islands densely covered by riparian forests. The zone starting from just below the Poringalkuthu Dam (400m above M.S.L.) up to the Athirappally waterfalls represents rich low altitude riparian wet evergreen forests. The continuous stretch of riparian vegetation, the river and the Vazhachal and Athirappally waterfalls makes this zone one of the most beautiful places in South India which attracts lakhs of visitors every year. At Vazhachal there are no residential areas except two Kadar tribal colonies and Forest Department staff quarters. Hence disturbance in this zone is comparatively less. The main disturbance is from tourism activities and is due to the Anamala road passing through the area. Tourism and allied activities are mainly located at Athirappally, Charpa and Vazhachal waterfalls and hence other areas in this zone are kept comparatively undisturbed. Presently, the intrusion of tourists to the nearby forest areas and riparian zone has been reported. The vegetation cover adjoining the riparian forests in this area consists mainly of deciduous forests and plantations

of teak and Bombax. The adjoining land cover of the Charpa area is mainly evergreen and semi- evergreen forest. The deciduous patches were also found downstream to Charpa. The characteristics of the land adjoining the riparian area are significant and exert great influence on the riparian vegetation of that area. Small patches of reed brakes are seen near Charpa before the Athirappally waterfalls. From Athirappally waterfalls up to Thumboormuzhi (120-50 M.S.L) the continuity of the riparian forests has been lost due to disturbances. Oil palm, rubber and other plantations of Plantation Corporation of Kerala, tourism activities in the Government and private sector and the activities of the local people have contributed to the depletion and loss of continuity of the vegetation. The riparian vegetation, especially in the river margins is highly reduced and is mainly due to the rubber and oil palm plantations. A number of small islets are present up to and just after Thumboormuzhi. These islets have good stretch of riparian vegetation. The riparian forest in these islets is also a unique feature of the Chalakudy River.

Dominant species in the riparian zone

The riparian vegetation is dominated by species *like Syzigium occidentale*, *Barringtonia acutangula, Madhuca neriifolia, Humboldtia vahliana, Mallotus aureopunctatus, Homonoia riparia, Hopea Sp., Ochlandra Sp., Bambusa Sp., Vateria* and *Ficus Sp.*. These plants are evergreen species and the first six species are endemic to the riparian habitat. The dominant evergreen and semi - evergreen species found in these zones are *Humboldtia vahliana, Barringtonia acutangula, Syzygium occidentale, Homonoia riparia, Madhuca neriifolia, Hopea parviflora, Vateria indica, Xanthophyllum flavescens, Elaeocarpus aporusa lindleyana, Xylia xylocarpa, Hydnocarpus alpina, Baccaurea courtallensi and Olea dioica.* Of these, most of the species are typical West coast evergreen and semi-evergreen elements and some plants are typical riparian components. The elements also represent various seral and edaphic communities of the west coast evergreen forests. The species like *Ochlandra, Bambusa* and *Macranga peltata* and some deciduous elements and the presence of weeds indicate the disturbances in the riparian forests. The vegetation above 50m altitude was found to possess this type of vegetation.

Fauna

Thrissur District is very rich in fauna, which is constituted by a large variety of mammals, birds, reptiles, amphibians, aquatic fauna, butterflies and other insects as well as micro-organisms. Faunal diversity is stated as follows –

Important mammals include lion-tailed macaque (*Macaca silenus*), bonnet macaque (*Macaca radiata*), Nilgiri tahr (*Nilgiritragus hylocrius*), Asian elephant (*Elephas maximus*), tiger (*Panthera tigris*), leopard (*Panthera pardus*), wild pig (*Sus scrofa*), barking deer (*Muntiacus muntjak*), sambar (*Rusa unicolor*), spotted deer (*Axis axis*), mouse deer (*Moschiola indica*), Nilgiri langur (*Semnopithecus johnii*), sloth bear (*Melursus ursinus*), Indian giant squirrel (*Ratufa indica*), Indian giant flying squirrel (*Petaurista philippensis*), gaur (*Bos gaurus*), etc. The main reptiles found in the District include - Indian cobra (*Naja naja*), king cobra (*Ophiophagus hannah*), Russell's viper (*Daboia russelii*), saw-scaled viper (*Echis carinatus*), Indian python (*Python molurus*), common rat snake (*Ptyas mucosa*), cochin cane turtle (*Vijayachelys silvatica*), Travancore tortoise (*Indotestudo travancorica*) and Western Ghats flying lizard (*Draco dussumieri*). Other Important reptiles are south Indian rock lizard (*Psammophilus dorsalis*), common Indian monitor (*Varanus bengalensis*), and terrapin (*Melanochelys trijuga*).

The District has good avian diversity. Important birds include Malabar pied hornbill (Anthracoceros coronatus), Great pied hornbill (Buceros bicornis), red spurfowl (Galloperdix spadicea), Malabar trogon (Harpactes fasciatus), blue-bearded bee-eater (Nyctyornis athertoni), black-naped oriole (Oriolus chinesis), crested tree swift (Hemiprocne coronata), brown fish-owl (Ketupa zeylonensis), lesser fish eagle (Ichthyophaga humilis), blue-headed rock-thrush (Monticola cinclorhynchus), Eurasian black-bird (Turdus merula), brown-breasted flycatcher (Muscicapa muttui), large-billed leaf warbler (Phylloscopus magnirostris), little spiderhunter (Arachnothera longirostris), great eared-nightjar (Eurostopodus macrotis), Malabar parakeet (Psittacula columboides), white-bellied treepie (Dendrocitta leucogastra), white-bellied blue flycatcher (Cyornis pallipes), small sunbird (Nectarinia minima), Nilgiri pipit (Anthus nilghiriensis), Nilgiri wood pigeon (Columba elphinstonii), grey-headed bulbul (Pycnonotus priocephalus), Nilgiri flycatcher (Eumyias albicaudata), large hawk cuckoo (Hierococcyx sparverioides), lesser adjutant stork (Leptoptilos javanicus), grey-headed fish-eagle (Ichthyophaga ichthyaetus), peninsular bay owl (Phodilus badius), oriental broad-billed roller (Eurystomus orientalis), darter (Anhinga melanogaster), little cormorant (Phalacrocorax niger), black eagle (Ictinaetus malayensis), black-capped kingfisher (Halcyon pileata) and black woodpecker (Dryocopus javensis).



Plate 1. Study area at Randukai, Pariyaram Forest Range



Plate 2. Study area at Wadakkancherry Forest Range

1.2.5. Human settlements within the forest limits

Two tribal communities were seen in the District and they are 1. Malayan and 2. Kadar.

Malayan The Malayans are the scheduled tribe found in the hill regions of Thrissur District. The word 'Malayan' indicates that 'one who resides in the hill'. They are dark to dark brown in complexion, short in stature, flat nose and thick lips. Nowadays, many of them are settled in colonies in the plains, mixing with non-tribal population. They are non-vegetarians and their main dish is 'kanji' (gruel). They cultivate roots, tubers and vegetables and collect medicinal plants from the core portion of forest limits.

Kadar Kadar is considered as the best representative of the integrated food gathering tribes of South India. The word 'Kadan' (plural – Kadar) in Malayalam means 'the dweller in the forest'. Both women and men are of dark complexion. According to the data collected from the Forest Department, the Kadar settlements were recorded in the District from Vazhachal (Charpa Forest Range), Pokayilappara (Vazhachal Forest Range), Poringalkoothu (Vazhachal Forest Range), Vachumaram (Kollathirumedu Forest Range), Chandanthodu (Sholayar Forest Range), Malakkapara (Sholayar Forest Range) and Anapantham (Vellikulangara Forest Range). Their staple food is rice, supplemented with roots and tubers. They developed appropriate technology for the collection of honey. Fishing is usually their part-time activity and they are not fond of any ornaments. They are the expert trackers and the Forest Department depends on them for all activities.

2. METHODOLOGY

The whole area was surveyed on foot and vehicle for a reconnaissance survey. Observational methods were used for the study. Field data were collected from April 2009 to March 2012.

2.1. Crop damage by wild animals

For assessing the crop damage, two methods were employed and they are 1. Quadrat method and 2. Structured questionnaire survey.

2.1.1. Quadrat method

In order to quantify the crops damaged by wild animals, the study locations were selected by a field survey. As information about the study was published in newspapers and visual media, several farmers in the forest fringes responded with information. From each Forest Range, two locations were selected randomly and the permanent quadrats were laid in their farms. Permanent quadrats of 10 m x 10 m were taken in the fringe areas of the Forest Ranges. Four quadrats (sample plots) in the mixed crop farms and one quadrat (control plot) in the Reserve Forest near the sample plots were taken from each location. Two more quadrats were also laid in the cultivated lands of each Forest Range, which were blocked or fenced to prevent the entry of wild animals, for quantifying the yield of major crops damaged. Each plot was demarcated and marked using ribbon. Forest Ranges with negligible cultivation of crops were omitted from quadrats, but case studies were conducted from such Ranges. Crop damage incidences were recorded from quadrats in each month (n=36) and the species of crops damaged was quantified. In order to quantify the consumption of tubers, estimates were taken after discussing with the farmer of the respective land. Following details were collected from each quadrat.

- Number of trees or plants damaged and undamaged
- Number of coconuts damaged in each month
- Number of indirect evidences of wild animals in each month
- Damage in the nearby areas to the quadrats

Enquires were also made among the farmers near the quadrats to confirm the crop raiding species and the quantity of crops damaged. Case studies were carried out for large herbivores, as they were not recorded from the quadrats. In such cases, emphasis was given to record the place and time of encounter, distance from the forest, age of the crops damaged

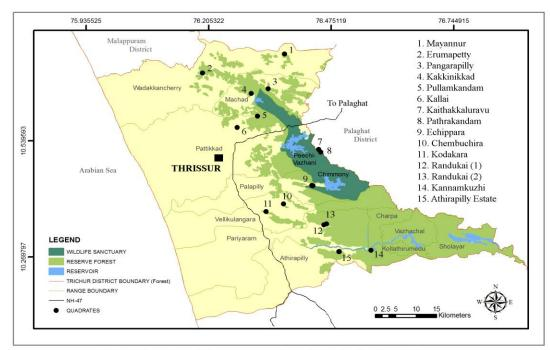


Fig. 6. Location of the permanent quadrates in the Forest Ranges of Thrissur District, Kerala.

and the mode of attack. Damaged and undamaged crops were quantified by running quadrats (10 m x 10 m) from the site of damage. Seasonal encounter of Asian elephants in the crop field was also calculated using the formula, Seasonal encounter index = (Mean encounter in different seasons/Overall mean) x 100.

The presence/absence data of animals were entered in data sheets. For each plot, details of the crop species, age of crop plant, number of damaged and undamaged plants, vegetation type, animal causing the damage, nature of damage and the cost and efficacy of the protection methods employed at the time of visit, were also recorded. Enquiries were also made with the cultivators in the area to confirm the species involved in the raids, frequency of raiding and other details such as the date and time of the raids. From these quadrats, indirect evidences left by the wild animals such as scats, droppings, diggings, feeding signs and scratching marks were identified.

A total of 103 permanent quadrats were taken from the Forest Ranges namely Wadakkencherry, Machad, Pattikkad, Peechi, Palappilly, Vellikulangara, Pariyaram, Charpa and Athirappally (Table 1). Forest Ranges with negligible cultivation of crops were not sampled and they were Vazhachal, Kollathirumedu and Sholayar. As the crop damage by wild animals was less in the Peechi-Vazhani Wildlife Sanctuary, Peechi Forest Range was not included in the initial observations. Later, it was found that, an arboreal mammal did huge economic loss to the farmers in this Range. Consequently, quadrats were laid in the enclosures namely Kaithakkaluravu and Pathrakandam on September 2009. Quadrats taken from Athirappally Forest Range (n=7) were omitted after 9 months of routine observation, because, no herbivores were recorded within the sample plots and in the nearby areas. As the Palappilly Forest Range of Chalakudy Forest Division and Charpa Forest Range of Vazhachal Forest Division were also occupied with monoculture plantations, all quadrats were taken from the same location, where the mixed cultivation was seen as in the form of a cluster in Echippara, near Chimmony Wildlife Sanctuary and Kannankuzhi near Athirappally water-falls. Apart from the permanent quadrats, a total of 238 running quadrats were taken from different Forest Ranges namely Pattikkad, Peechi, Palappilly, Pariyaram, Vellikulangara, Athirappally and Charpa, as a part of case studies. These quadrats were laid after getting information from the farmers during the field visit and based on newspaper reports on damaging the crops by wild animals.

Forest Division	Forest Range	Location	Latitude & Longitude	Number of samples
	Locat	tion of permanent qua	drats	
Thrissur	Wadakkencherry	Mayannur	10 ⁰ 44'27.6''N 76 ⁰ 22'22.8''E	5
		Erumappetty	10 [°] 41'49.2"N 76 [°] 11'32.28"E	7
	Machad	Pangarapilly	10 ⁰ 39'38.52''N 76 ⁰ 20'12.84''E	5
		Kakkinikkad	10 ⁰ 38'59.64''N 76 ⁰ 17'57.12''E	7
	Pattikkad	Pullamkandam	10 ⁰ 35'47.76''N 76 ⁰ 18'47.88''E	7
		Kallai	10 ⁰ 34'13.08''N 76 ⁰ 16'6.6''E	5
Peechi-Vazhani Wildlife Sanctuary	Peechi	Kaithakkaluravu	10 ⁰ 30'47.16''N 76 ⁰ 27'8.64''E	5
		Pathrakandam	10 ⁰ 30'47.49"N 76 ⁰ 27'8.81"E	7
Chalakudy	Palappilly	Echippara	10 ⁰ 26'6.36"N 76 ⁰ 26'7.8"E	12
	Vellikulangara	Chembuchira	10 ⁰ 23'33.36"N 76 ⁰ 22'14.52"E	5
	D	Kodakara	10 ⁰ 22'29.64''N 76 ⁰ 19'55.92''E 10 ⁰ 20'38.84''N	7
	Pariyaram	Randukai (1)	10 20 38.84 N 76 ⁰ 27'34.2''E 10 ⁰ 20'46.68''N	5
Washaahal	Charma	Randukai (2)	$76^{0}27'54''E$ $10^{0}17'6.72''N$	7
Vazhachal	Charpa A thirappally	Kannankuzhi	$10^{-}17^{-}6.72^{-}N$ $76^{0}33'47.52''E$ $10^{0}17'1.68''N$	12 7
	Athirappally	Athirappally Estate	$76^{0}30'2.52"E$	1
	103			

Table 01. Details of the sample plots selected from Forest Rangesin the Thrissur District

2.1.2. Factors affecting the human-elephant conflict

For identifying the variables associated in the occurrence of human-elephant conflict, binary logistic regression was carried out. The intensive study area was divided into grid cells with a size of 2 km x 2 km. To facilitate the data analysis, all the independent variables were superimposed on to the grid cells, which covered the range of elephants. The grid cell containing the HEC locations was taken as a conflict cell. The non-conflict cells were selected by simple random method and four locations within each cell were selected non-randomly. The values of environmental variable were recorded from the locations and its mean value was taken for the analysis. As the human-elephant interaction was absent in the

western side of the District, cells with non-forest areas were omitted. The entry and exit of environmental variables were determined by Wald Statistic with *P*-values of 0.05 and 0.1 respectively. Spearman's rank correlation (r_s) was used to observe the association between predicted probabilities of the occurrence of crop damage from the logistic model and number of crop raiding incidents in the grid cells.

2.1.3. Consumption of coconut by Indian giant squirrel

The consumption of coconut by Indian giant squirrel was quantified by taking quadrats of 10 m x 10 m systematically in the fringe areas of the three Forest Ranges, where this behaviour was observed. Six quadrats with 20 coconut trees were marked in the Machad Forest Range, three quadrats with 6 coconut trees in Palappilly Forest Range and three quadrats with 10 coconut trees observed in Peechi Forest Range of Peechi-Vazhani Wildlife Sanctuary. As the forest fringes of Palappilly Forest Range was extensively occupied with rubber plantation, all quadrats were laid in the same location. Data were collected from April 2009 to March 2012 and the coconuts consumed per tree were recorded in each month (n=36) from the quadrats. Feeding behaviour of the species was quantified using Altman's sequence sampling method (Altman, 1974), in which, the time of encounter and duration for consuming single coconut were documented with a stop watch. Seven observations were recorded from Machad Forest Range and one was from Peechi Forest Range and total time of observation was 19 hours.

2.1.4. Estimating the availability of food for Indian giant squirrel

Availability of natural food within the Reserve Forest was estimated by employing Point centered quarter method. Point Centered Quarter method (PCQ) is the most commonly used distance sampling method for the estimation of tree density (Cottam & Curtis, 1956). Four transects of 100 m length were laid in four directions (90^{0}) (Fig. 7). In each transect, a minimum of five sampling points were taken at 20 m interval and within each sampling point four quarters were marked. In each quarter, nearest tree with more than 10 cm DBH was selected and the distance from the centre to the tree was measured. Distance to the nearest trees was estimated in all the four quarters. The trees were identified with the help of experts in KFRI. The identity of trees inside the control plots was identified and their diameter at breast height (DBH) was measured using a tape.

2.1.5. Assessment of paddy damage

Peafowl and other birds made extensive damage on paddy and vegetables in Wadakkencherry Forest Range of Thrissur Forest Division. Paddy damage by peafowl and other birds was assessed by enclosure experiment, which was conducted near Chulannur Peafowl Sanctuary $(10^{0}43^{\circ}55.2^{\circ})$ & $76^{0}19^{\circ}54.48^{\circ}$ E), Chulannur (Plate 3). Plots of paddy field were protected with metallic frames and plastic nets (10 m x 10 m) to prevent the consumption of paddy by peafowl and other birds. They functioned as control plots. Consumption of paddy was estimated by comparing the yield of paddy from the control plots and the sample plots. Four plots (2 control and 2 experimental) were monitored in four seasons (December 2009, September 2010, December 2010 and September 2011).

2.1.6. Estimation of economic loss

Estimation of the economic loss to farmers was calculated on the basis of the market price of the commodities during the study period, collected from the website of Farm Information Bureau, Kerala. In each month (n=36), the price of commodities in central Kerala for 3 days were selected, with a gap of 10 days. Economic loss was calculated by multiplying the average market price of the commodities and the quantity of crops damaged from the quadrats. For estimating the potential loss of perennial crops, initially, its economic life period was divided into immature phase and productive phase. If a crop damaged during the immature phase, the potential value was considered as the market price of a new plant or a seed. Potential value of the crops damaged during the productive phase was estimated by multiplying the average market price of the yield during the study period and overall yield per tree during its economic life period. The perennial crops in the forest fringes are prone to get damaged at any age due to wild animals. In order to quantify the loss, the productive phase was equally divided into two age classes, *i.e.* primary stage (the period from initial stage of bearing to the middle age of its productive phase) and secondary stage (the period from the middle age of productive phase to the end of its economic life period). If the crops were damaged during the primary stage, the overall potential value of the perennial crop was considered and if the crops were damaged during the secondary stage, half portion of the overall potential value was accounted. Only the perennial crops having serious damage by wild animals (partial damage was not considered) and the species of crops damaged not less than 15 trees were accounted for the potential loss estimation. Average yield per annum of the perennial crops was collected from Rubber Board Kottayam, Kerala and Kerala Agricultural University, Thrissur, Kerala.

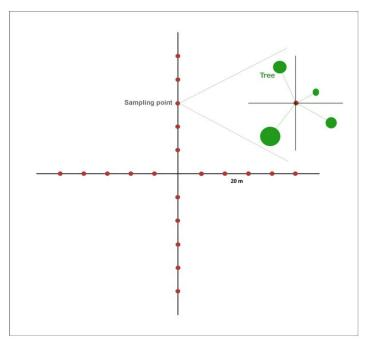


Fig. 7. Pictorial representation of Point Centered Quarter (PCQ) method.




Plate 3. Paddy enclosure experiment conducted in the paddy field near Chulannur Peafowl Sanctuary, central Kerala.

2.2. Control measures

2.2.1. Chilli-rope and chilli-dung brick

Chilli powder makes irritation to elephants. In chilli-rope method, coir rope was saturated with the mixture of chilli powder and used engine oil and it was positioned around the cultivation (Chelliah et al., 2010). This will produce burning sensation to the elephants. Two places namely Athirappally $(10^{0}17'15"N \& 76^{0}33'50.4"E)$ of Charpa Forest Range and Ayyampuzha (10⁰16'17.4"N & 76⁰27'31.32"E) of Athirappally Forest Range were selected for chilli-rope experiment. Chilli-rope was prepared by smearing the coir rope (5 cm circumference) with a mixture of chilli powder (Capsicum sp.) and used engine oil in the ratio of 1:2 (3 L engine oil:1.5 kg chilli powder). Engine oil helps to stick the chilli powder on the coir even in heavy rain. Chilli-rope was tied along the boundary of the forest, where in adjacent private lands were planted with jackfruit (Artocarpus heterophyllus), arecanut (Areca catechu), coconut and plantain (Musa paradisiaca). The entry points of elephants were identified and monitored before installing the chilli-ropes. The coir-rope was 150 m in length and fixed at 2 m above the ground level, where in the adult elephants would get a chance to touch the rope just below the eye level. For smearing the entire coir rope with the mixture, 4 L of engine oil were used. The mixture was applied 9 times on the coir rope after examining the presence of chilli on the rope. The encounter of elephants with the chilli-rope and its efficiency were monitored on each day.

Chilli-dung brick was prepared by mixing the chilli powder and elephant-dung and allowing it to dry and this was burned near the crop field. The noxious smell emanating from the chilli-dung brick will disturb the elephants, producing sneezing or burning sensation (Osei-Owusu *et al.*, 2008). Chilli-dung brick experiment was conducted at Athirappally $(10^{0}17'15"N \& 76^{0}33'50.4"E)$ of Charpa Forest Range, where the presence of elephant was frequent in the crop field. Chilli-dung brick was produced by mixing chilli powder with fresh cow-dung, initially in the ratio 1:5 (1 kg chilli powder : 5 kg cow-dung) and later 1:1 and allowing it to dry keeping in a mould with a dimension of 15 cm x 15 cm x 15 cm. Cow-dung was used due to the shortage of elephant-dung near the locality. Moreover, discussion was made with African researchers on the ratio of chilli powder and cow-dung and confirmed that, 1:5 ratio is sufficient to deter wild elephants under African conditions. This dried mixture (Chilli-dung brick) was then burned in the field after getting information from the local people about the presence of elephants or the sound of elephants in the nearby Reserve Forest. The entire study area (1000 m²) was planted with edible crops for elephants like jack

tree and cash crops such as coconut tree, areca nut tree and rubber. In each case, 2 chillibricks were burned in the plot with a gap of 100 m. Efficiency of chilli-brick was evaluated from May 2010 to November 2010 and observations were recorded on encounter of elephants in the area or the attempt of elephants to enter the crop fields.

2.2.2. Yellow-coloured plastic sheet fence

During the field survey, application of yellow plastic sheet as fence in Pariyaram Forest Range was recorded in a newly planted rubber plantation, for deterring the herbivores (wild pig and sambar). This innovative remedial measure was known to prevent the entry of wild animals to the crop field and its efficiency was evaluated in Randukai $(10^{0}20'38.4"N \& 76^{0}27'34.2"E)$ of Pariyaram Forest Range. The study area was selected in a private land (fringe area of the forest) having mixed cultivation. Yellow plastic sheet (6 feet height) was fixed in the boundary of this farm spanning an area of 16,000 m². Overall expenditure of the experiment, including the cost of sheet and its installation was around Rs. 15,000/-, which was invested by the farmers. A total of 12 quadrats (10 m x 10 m) were taken for evaluating the efficiency of this method. Five quadrats each were selected randomly from the area where this method employed and an open private land having mixed cultivation (without any remedial measure). Two more quadrats were also taken in the Reserve Forest as control plots. All the quadrats were laid within a km². Month-wise observation was recorded from the quadrats and the per cent of encounter was documented from April 2010 to March 2011 (n=12).

2.2.3. Solar electric fence

Twelve quadrats (10 m x 10 m) were laid in two locations for evaluating the efficiency of this method. Six quadrats were taken within the crop field, protected by solar electric fence and 6 quadrats in the Reserve Forest. All the quadrats were laid within 250 m². Month-wise observation was recorded from the quadrats and the per cent of encounter was documented from April 2010 to March 2011 (n=12) in the Palappilly Forest Range; whereas, in the Peechi Forest Range, it was recorded in each week from January 2012 to December 2012 (n=12).

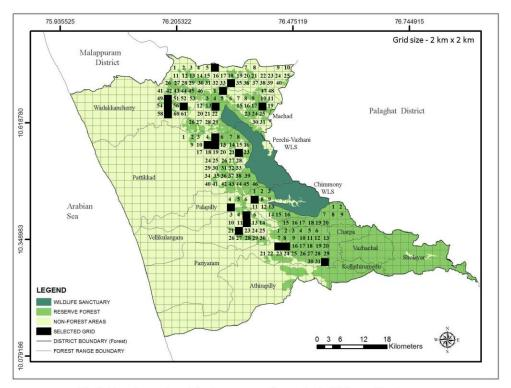


Fig. 8. Locations selected for focus group discussion in Thrissur District.

2.3. Conservation attitudes

Structured questionnaire survey was carried out in the Forest Ranges of Thrissur District to find out the conservation attitude of local people (Christopher, 1998). The whole study area was divided into grids with a size of 2 km x 2 km (Fig. 8). Non-forest areas towards the western side of the District and wildlife sanctuaries were omitted from the grids, as the human-wildlife interaction in the non-forest areas and human habitations within the wildlife sanctuary were negligible. Grids were selected using simple random method for the survey. From each Forest Range, 10 % of the total grids were selected randomly and the houses within the grids were selected non-randomly (Table 2). Ten houses were selected for the survey from each grid. Sixty questions were included in the questionnaire proforma, mainly focusing on details of the area, cultivation, crop damage, lifting of livestock, human casualties and social dimension. Emphasis was also given to record information pertaining to human-wildlife conflicts and the management of wildlife resources. Interviews were conducted primarily with the head of the household, of which mostly were male. The exception was where they were absent during the household visit. Interviewees were made in the homes and roughly 15 to 20 minutes was utilised for a respondent. If a member of 18 years of age or older was absent during the survey, the house was skipped and the next house was surveyed.

Almost all questions were close ended (close ended questions have multiple options and respondents are required to choose one from among these options, therefore, respondents are directed to the interviewers own set response, whereas open ended questions have no options and respondents are required to answer themselves) for simplicity in quantitative analysis.

Specifically, information was collected on the following:

- a. Details of the area: Name of colony, Panchayath, ward, nature of settlement and nearby vegetation.
- b. Demographics: Name, age, occupation, education, native/migrated status, fuel wood and water source of the respondents.
- c. Details about cultivation: Land holding, crops cultivated extent and perception of damage, ranking of crops prone to damage as well as ranking of raiding species, mode of attack, annual loss, compensation details and protective methods to mitigate the crop raiding.

- d. Livestock lifting: Incidences of livestock lifting, species involved, mode of attack, compensation status and maintenance of livestock.
- e.Human casualty/injury: Details of victims, animals involved, location, mode of attack and compensation details.
- f. Social dimension of crop raiding: Land tenure system, degree of dependence on agriculture local beliefs and taboo systems regarding wildlife etc.

Sl. no.	Forest Ranges	Total grids	Grids selected using random table	Number of houses surveyed
1	Wadakkencherry	63	6, 34, 50, 55, 57, 59	60
2	Machad	31	2, 14, 18	30
3	Pattikkad	46	5, 11, 12, 22	40
4	Palappilly	16	7, 10	20
5	Vellikulangara	30	5, 12, 22	30
6	Pariyaram	32	14, 15, 32	30
		210		

Table 2. Grids selected using simple random method

A total of 210 houses were surveyed from 6 Forest Ranges namely Wadakkencherry, Machad, Pattikkad, Palappilly, Vellikulangara and Pariyaram (Table 2). Other Forest Ranges namely Athirappally, Charpa, Vazhachal, Kollathirumedu and Sholayar of Vazhachal Forest Division were omitted from the survey, as the cultivation of crops was negligible in these Ranges.

2.3.1. Predicting the potential areas of crop loss

Nineteen grama panchayaths are facing serious crop damage in the District and 60 % of the affected grama panchayaths (Table 20) were selected for predicting the potential areas. Different candidate models were prepared based on the variables of questionnaire survey and the top model was selected for identifying the factors associated in the prediction (Karanth *et al.*, 2012; Karanth *et al.*, 2013). Various hypotheses about the characteristics of crop damage reported in the focus group discussion were used for representing the models. The Pearson's correlation coefficients were calculated to find the colinearity of variables involved in each

model. The Corrected Akaike's Information Criterion (AIC_c) was used for defining the models, evaluating the model fit and recognizing the variables of crop damage. The best models (cumulative weight>0.95) were selected to estimate the probabilities of crop loss (Burnham and Anderson, 2002) and their weighted estimated probability at each sampled location was provided to produce the posterior probability map. Ordinary kriging (spherical model) in the spatial analyst tool of Arc Map v.9 GIS Software Package was used to fit the weighted estimated probability.

2.3.2. Analysis of newspaper media reports

Reports on human-wildlife conflict in the newspapers were collected during the study period and analysed. The newspapers were 1. The Hindu, 2. New Indian Express, 3.Decan Chronicle (Kochi Edition), 4. Mathrubhumi, 5. Malayala Manorama, 6. Maadhyamam (Thrissur Edition) and 7. Chandrika (Malappuram Edition).

3. RESULTS

3.1. Crop damage

Animals involved in crop damage in Thrissur District were Wild pig (*Sus scrofa*), Indian elephant (*Elephas maximus*), Indian crested porcupine (*Hystrix indica*), Indian pea fowl (*Pavo cristatus*), Indian giant squirrel (*Ratufa indica*), giant flying squirrel (*Petaurista philippensis*), spotted deer (*Axis axis*) and sambar (*Rusa unicolor*). Most important crops damaged were coconut, plantain, rubber, paddy and underground tubers like yam, colocasia, sweet potato, tapioca and vegetables like pea, cucumber, pumpkin, ash gourd and brinjal. Number of plants damaged by wild animals in the permanent quadrates is given in the Table 3.

Sl. no.	Species		ivated in the lrates	No. of coconut trees in the	No. of coconuts
по.		Total plants	No. of plants		damaged
		cultivated	damaged	quadrates	
		Wadakkencher	ry Forest Range		
1	Rubber	12	-		
2	Plantain	8	-		
3	Turmeric	8	-	10	115
4	Таріоса	150	21	_	
			orest Range		
1	Rubber	13	-		1467
2	Plantain	38	6	20	
3	Tapioca	20	-	20	
4	Colacasia	2	2		
		Pattikkad F	Forest Range		
1	Rubber	35	-	10	8
2	Plantain	108	24	10	0
		Peechi Fo	orest Range		
1	Rubber	21	-		
2	Areca nut	14	-	10	1429
3	Plantain	52	-	10	1429
4	Capsicum	8	-		
•					
		Palappilly F	Forest Range		
	Areca nut	Palappilly F	Forest Range		
1 2	Areca nut Tapioca		-	6	203

Table 3. Number of plants damaged by wild animals in thepermanent quadrates in the study area.

		Vellik	ulangara Forest Range		
1	Rubber	16	-		
2	Areca nut	7	-	0	01
3	Plantain	25	-	9	91
4	Elephant yam	3	-		
			yaram Forest Range		
1	Areca nut	8	-		
2	Plantain	74	3		60
3	Elephant yam	9	6	9	
4	Colacasia	4	4	3	
5	Nutmeg	1	-		
6	Rubber	8	-		
		Ch	arpa Forest Range		
1	Rubber	25	-		
2	Colacasia	8	8	11	0
3	Elephant yam	2	2		

3.1.1. Asian elephant (*Elephas maximus*)

This species comes under Schedule I of the Wildlife Protection Act and listed as endangered species by IUCN due to poaching, habitat loss, degradation and fragmentation. It inhabits grasslands, dry deciduous, moist deciduous, evergreen and semi-evergreen forests.

Asian elephants are in conflict with people at Malakkappara the eastern most part of the District. Cash crops damaged by elephants in the District were plantain (Musa paradisica), coconut (Cocos nucifera), arecanut (Areca catechu), oil palm (Elaeis guineensis), rubber (Hevea braziliensis), cocoa (Theobroma cacao), turmeric (Curcuma longa) and nutmeg (Myristica fragrans). Human-elephant conflict was reported from Thekkumpadam, Mayiladumpara, Vazhakkumpara, Chelikkuzhi. Jandamukku, Thamaravellachal, Edasserymukku, Marottichal and Vallore of Pattikkad Forest Range; Olakara of Peechi Forest Range; Echippara and Elikode of Palappilly Forest Range; Nayattukundu, Vellikulangara, Kormala, Randukai and Peelarmuzhi of Pariyaram Forest Range; Ayyampuzha of Athirappally Forest Range; Athirappally of Charpa Forest Range; Vachumaram of Kollathirumedu Forest Range and Malakkappara of Sholayar Forest Range (Fig. 9). Vellikulangara, Vazhachal, Kollathirumedu and Sholayar Forest Ranges were not experiencing elephant raids. Damage to human property and houses was serious in the above Ranges.

Intensive crop damage was not reported from Peechi, Vellikulangara, Vazhachal, Kollathirumedu and Sholayar Forest Ranges. Damage to property and houses was a grave problem in the above Ranges. Pattikkad, Palappilly and Pariyaram Forest Ranges were facing severe crop damage due to elephants. The NH-47 from Ernakulam to Coimbatore and passing

through the Peechi-Vazhani Wildlife Sanctuary blocks the movement of elephants to the northern portions of the District like Machad and Wadakkencherry Forest Ranges (Fig. 9). But it was recorded that, elephants do come up to 2 km near the NH-47, at Kuthiran Mala. Elephants were frequent crop raiders in the eastern part of the District and the financial loss due to a single raid is also very high. Early midnight was the preferred time for crop raids (n=16). As more and more people are putting pressure on the forest areas of the eastern side of the District, human-elephant conflict is also growing.

Farmers in the fringe areas of the forest encourage different varieties of crops like coconut, areca nut, rubber, plantain, paddy and pineapple. Rubber is the main cash crop in the forest boundaries of the District. During the study period, elephants fed mostly on plantain, areca nut and coconut. Rubber, nutmeg and cocoa were also damaged as they were planted as intercrop in the plantations. In the plantations of Plantation Corporation of Kerala (PCK) in the Athirappally Forest Range, oil palms were damaged and the emerging shoots were consumed. Elephants raided up to 400 m inside the cultivated crops. While raiding crops, on an average 5.42±1.68 elephants were recorded per herd and 65% of herds had juveniles. Highest crop damage was reported during the months of September and October (Fig. 10).

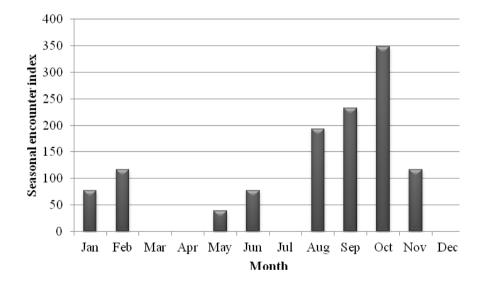


Fig. 10. Seasonal variation in crops damaged by Asian elephants in Thrissur District (April 2009 – March 2012).

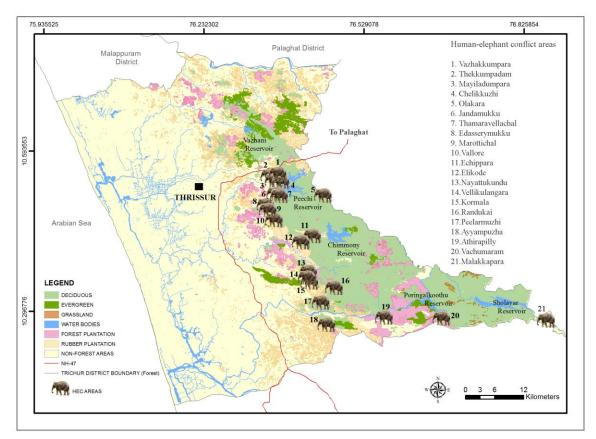


Fig. 9. Locations of human-elephant conflict (HEC) in Thrissur District.

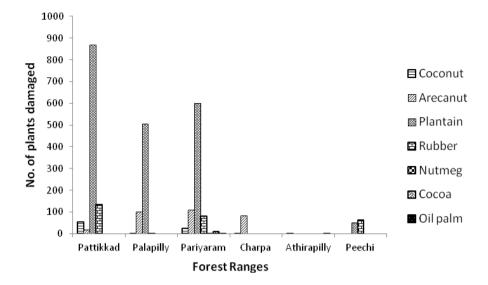


Fig.11. Crops damaged by Asian elephants in different Forest Ranges (April 2009 – March 2012).

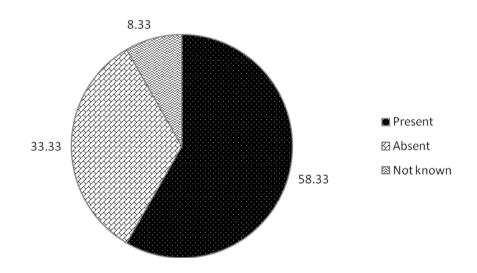


Fig. 12. Percentage of juveniles in a herd while damaging crops (n=24).

Thirty one cases of encounters in crop fields were reported during the period. Pariyaram Forest Range, followed by Palappilly and Pattikkad were facing serious crop damage. Most of the encounter (83.87%) was recorded in the early mid night (2000 hrs – 0000 hrs) and diurnal feeding (1500 hrs) was reported from Vallore of Pattikkad Forest Range. Seventy four per cent of the total encounters occurred during the north-east monsoon season (September – December).

Elephants mostly damaged plantain (74.11%), followed by areca nut tree (11.38%) and coconut tree (3.37%). Rubber tree (10.44%), nutmeg plant (0.14%), oil palm (0.18%) and cocoa plants (0.37%) were also destroyed, as they were planted as intercrop in the

plantations. Farmers cultivated plantains in the initial stages of newly planted rubber. While consuming plantains, the unpalatable rubber plants were destroyed. This inter-crop pattern was found in 30 % of total area raided, namely Pattikkad (43.43%), Palapilly (27.91%), Pariyaram (23.21%) and Peechi (22.22%) (Table 4). No rubber plants were destroyed in Palappilly Forest Range, because, the age of the plants exceeded more than 3 years and all immature trees were survived while consuming plantains. The pseudo-stem of the plantain was preferred as staple food, but the unripe fruit was left behind. All the plants were destroyed during the same period. Forty nine per cent of areca nut trees were trampled during the immature phase and the remaining occurred in the productive phase. Most of the coconut trees were also uprooted during the productive phase (76.09%) and the fresh leaves of the trees were consumed.

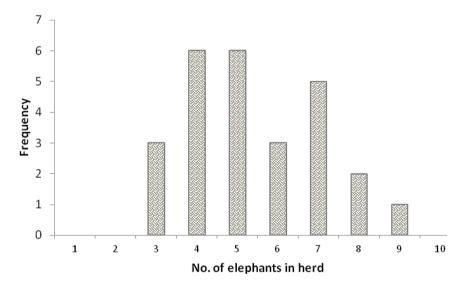


Fig. 13. Group composition of Asian elephants engaged in crop damage in Thrissur District (n=26).



Plate 4. Inter-crop pattern was seen in the marginal areas.



Plate 5. Coconut and arecanut trees were uprooted at Charpa Forest Range.



Plate 6. Oil palm was uprooted at Athirapilly Forest Range.

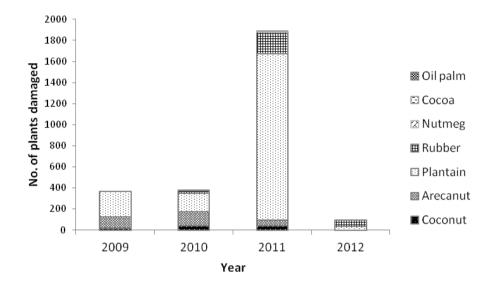


Fig. 14. Incidence of crop damage by Asian elephant in Thrissur District (April 2009 – March 2012).

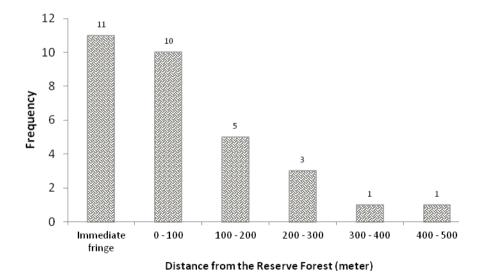
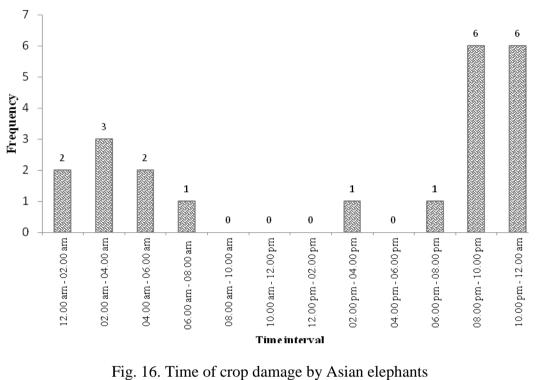


Fig. 15. Distance from Reserve Forest to the crop fields (n=31).



in Thrissur District (n=22).

Table 4. Locations of elephant damage in the Forest Ranges of Thrissur District (n=238).

Forest Ranges	Total area of crops damaged (ha)	Damaged area with inter-crops (ha)
Pattikkad	0.99	0.43
Palapilly	0.43	0.12
Pariyaram	0.56	0.13
Charpa	0.18	0
Athirapilly	0.04	0
Peechi	0.18	0.04
Total	2.38	0.72

The negative interaction between humans and elephants in Thrissur District was linked to the attitudes and activities of humans. Sukumar (1985) stated that during dry season (January - April), browsing is important for elephants and the rainy season (May - August) is the time for consuming freshly growing tall grass. When the tall grass becomes unpalatable, they will consume protein rich fodder during the north-east monsoon season (September - December) and they may come to low elevation area. In Thrissur District, the fringe areas of the Forest Ranges namely Pattikkad, Palappilly, Pariyaram and Peechi are not recorded as core range of elephants earlier. Planting of cash crops in the immediate fringe areas of the forest attracted elephants to human habitations. During the encounter, elephants preferred mature plantains and consumed the pseudo-stem of the plants. Inter-crop pattern was seen maximum at Pattikkad Forest Range in the raided areas, followed by Pariyaram and Peechi Forest Ranges (Table 4). Inter-crop pattern in the fringe areas fuelled human-elephant interactions. Yielding of plantains during the north-east monsoon, season also boosted the human-elephant conflict, because, the movement of elephants to low elevation area is frequent during this period. As the market price of rubber is high compared to other crops, the farmers are not ready to bear the damage due to the Asian elephants.

3.1.2. Wild pig (Sus scrofa Linnaeus)

The species is distributed in all the Forest Ranges in the District, including different type of plantations. It is a nocturnal feeder and chooses tubers among the crops. Damage to crops was reported from the Forest Ranges namely Pattikkad, Peechi, Wadakkencherry, Machad, Palappilly, Pariyaram, Vellikulangara and Charpa. Highest crop damage was reported from Wadakkencherry followed by Pariyaram and Machad. As the cultivation of crops was negligible in Athirappally, Vazhachal, Kollathirumedu and Sholayar forest ranges, crop damage due to wild pig was not recorded from these Ranges. It mainly consumed fallen coconuts in the fringe areas of the forest followed by tubers and plantains. Coconuts were consumed by removing the mesocarp and endocarp and feeding the endosperm. Occasionally, coconuts were carried to the forest and consumed there. Banana, rhizome of the plantain and tubers like tapioca, Colocasia etc. were preferred items as food. As this species belongs to the omnivore category, soil organisms were also fed by grubbing the soil and this mode of attack was recorded from the paddy fields while searching the earthworms, which ultimately damaged the paddy also.

Years	Months	the Forest Ranges*							
1 cars		Mac	Wad	Pal	Par	Vel	Pat	Pee	Cha
	Apr	-	-	-	+	-	+	+	-
2009	May	-	-	-	+	-	+	-	-
2009	Jun	+	-	-	+	+	-	-	-
	Jul	-	-	-	+	-	+	-	+

Table 5. Presence of wild pig recorded from different Forest Ranges in different months

	Aug	+	-	-	-	+	-	-	-
	Sep	+	+	+	_	+	_	_	-
	Oct	+	+	-	-	+	-	+	-
	Nov	+	+	+	+	-	+	+	+
	Dec	+	+	-	+	-	+	+	+
	Jan	+	+	-	-	-	-	+	+
	Feb	-	+	-	-	+	-	-	+
	Mar	-	+	+	+	+	-	+	+
	Apr	+	+	-	-	-	-	-	-
	May	-	-	+	-	-	-	-	-
2010	Jun	-	-	-	+	+	+	-	+
2010	Jul	-	+	-	-	+	-	-	+
	Aug	+	+	-	+	+	-	+	-
	Sep	+	+	-	+	+	+	+	-
	Oct	+	+	+	+	+	+	+	-
	Nov	+	+	+	+	+	+	+	+
	Dec	+	+	-	+	-	+	+	+
	Jan	+	+	-	+	-	+	+	-
	Feb	-	+	-	+	-	-	+	-
	Mar	+	+	-	-	-	+	-	+
	Apr	-	-	-	+	-	+	+	+
	May	-	+	+	-	-	-	-	-
2011	Jun	-	+	-	+	+	+	-	+
2011	Jul	-	-	-	-	+	-	-	+
	Aug	+	+	-	-	+	-	+	-
	Sep	+	+	-	-	+	+	+	-
	Oct	+	+	+	+	+	+	+	-
	Nov	+	+	+	+	+	+	+	+
	Dec	+	+	-	+	-	+	+	+
	Jan	+	+	+	+	+	+	+	-
2012	Feb	-	+	+	+	+	+	-	+
	Mar	-	+	-	+	+	+	+	+

+ Presence reported- Absent

***Forest Ranges**

- Machad Wadakkancherry Palapilly Pariyaram Vellikulangara Pattikkad Mac -Wad Pal -Par -Vel -Pat Pattikkad -
- Peechi Pee -Charpa Cha -



Plate 7. Plantain was damaged by wild pig at Machad Forest Range



Plate 8. Colocasia was damaged by wild pig at Vellikulangara Forest Range



Plate 9. Paddy field was damaged at Wadakkancherry Forest Range

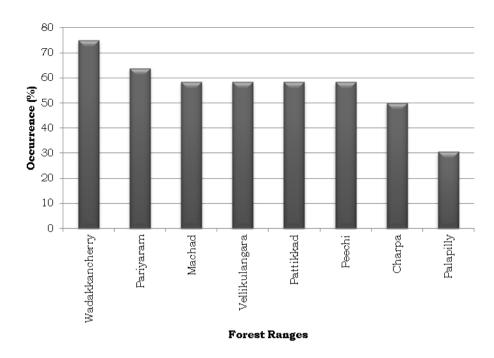


Fig. 17. Percentage occurrence of wild pig in the fringe areas of different Forest Ranges in Thrissur District (n=36).

3.1.3. Indian crested porcupine (Hystrix indica Kerr)

It is the largest rodent in India, reported from all the Forest Ranges, but crop damage was recorded from Pattikkad, Peechi, Wadakkencherry, Machad, Palappilly, Pariyaram, Vellikulangara and Charpa Forest Ranges. It consumed fallen coconuts on the ground and debarked the basal portion of coconut trees in the forest fringes. Damage to crops was highest in Vellikulangara Forest Range. Like wild pig, coconuts were consumed by removing the mesocarp and endocarp and then consuming the endosperm. But the method of consumption was different from wild pig and in this species; they removed mesocarp by sharp edges with uniform size (Plate 12). As the Indian crested porcupine belongs to the order Rodentia, cutting of plastic nets and entering the crop fields was recorded from Machad Forest Range.

Table 6. Presence of Indian crested porcupine recorded from different Forest Ranges in
Thrissur District

Voor	Month	Forest Ranges*							
Year	Month	Mac	Wad	Pal	Par	Vel	Pat	Pee	Cha
	Apr	-	-	-	+	-	-	-	-
	May	-	-	-	-	-	-	-	-
2009	Jun	-	-	-	-	+	-	-	-
	Jul	-	-	-	+	+	-	-	-
	Aug	-	+	-	+	-	-	-	-

	a								
	Sep	+	+	-	-	+	-	-	-
	Oct	+	-	-	-	+	-	-	-
	Nov	-	-	-	-	-	-	-	-
	Dec	+	-	-	-	+	+	-	_
	Jan	-	-	-	-	+	-	-	-
	Feb	-	-	-	-	+	-	-	-
	Mar	-	+	-	-	-	-	-	-
	Apr	-	-	-	-	+	-	-	-
	May	-	-	-	-	+	-	-	-
2010	Jun	-	-	-	+	+	-	-	-
2010	Jul	+	+	-	-	+	-	-	-
	Aug	-	-	-	-	+	-	-	-
	Sep	-	-	-	-	-	-	-	-
	Oct	+	-	-	-	+	-	-	-
	Nov	+	-	-	-	+	-	-	-
	Dec	+	-	-	-	+	-	-	-
	Jan	-	-	+	-	+	+	+	-
	Feb	+	-	-	-	+	-	-	-
	Mar	-	-	-	+	+	-	-	-
	Apr	-	-	-	-	+	-	-	-
	May	-	-	-	+	+	-	-	-
2011	Jun	-	-	-	-	+	-	-	-
2011	Jul	+	+	-	-	+	+	-	-
	Aug	-	-	-	-	+	-	-	-
	Sep	-	-	-	-	-	-	-	-
	Oct	+	-	-	-	+	-	-	-
	Nov	+	-	-	-	+	-	+	-
	Dec	+	-	-	-	+	-	-	-
	Jan	+	-	-	-	-	-	+	-
2012	Feb	-	+	-	-	+	-	-	-
	Mar	+	+	-	-	+	-	-	-

+ Presence reported

- Absent

***Forest Ranges**

- Mac
- Machad Wadakkancherry Palapilly Pariyaram Vellikulangara Pattikkad -Wad
- Pal _
- -Par
- Vel
- Pat
- Peechi Pee
- Cha Charpa



Plate 10. Coconuts were damaged by Indian crested porcupine at Vellikulangara Forest Range



Plate 11. Coconut plant was damaged by Indian crested porcupine.at Vellikulangara Forest Range.



Plate 12. Wild pig removed mesocarp with irregular shape (above) and Indian crested porcupine removed mesocarp with sharp edges (below).

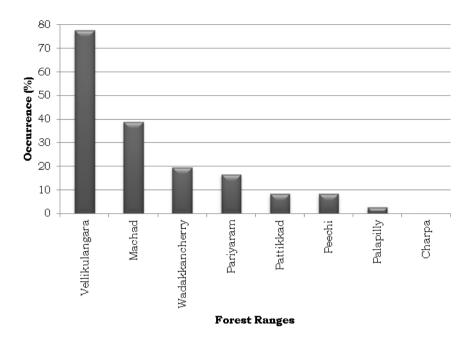


Fig. 18. Percentage occurrence of Indian crested porcupine in the fringe areas of different Forest Ranges in Thrissur District (n=36).

3.1.4. Indian giant squirrel (Ratufa indica maxima Schreber)

Indian giant squirrel was recorded from all the Forest Divisions and Wildlife Sanctuaries of the Thrissur District, but the consumption of tender coconuts was observed only from Peechi, Machad and Palappilly Forest Ranges (Fig. 21). Coconuts were consumed by making a hole into the endocarp after removing the mesocarp (Plate 14). It took the endosperm with its fore-limb and consumed the coconut water after inserting head through the hole. The opening had a circumference of 19.1 ± 4.2 cm (n=200). As the endocarp of the pre-ripened coconut is comparatively soft, the animal could easily use its incisors to open the hard nut. Even though the presence of species was recorded throughout the year, highest consumption was recorded during the month of November (3.04 ± 0.61 nuts/tree), followed by December and January and minimum in the month of May (0.79 ± 0.23 nuts/tree).

Indian giant squirrel is doing damage to coconuts in Machad Range (Pangarapilly and Kakkinikkad). The feeding of Indian giant squirrel on coconuts was recorded for the first time in India during this study. During the initial period of study, the damage was approximately 2 coconuts/tree/month in the fringe areas of the forest. But later observations revealed an increase of up to 4 to 5 nuts/tree/month.

	Machad Fo	orest Range	Palapilly F	orest Range	Peechi For	est Range	Mean nut
Months	Number of nuts destroyed (n=20)	Nuts destroyed per tree	Number of nuts destroyed (n=6)	Nuts destroyed per tree	Number of nuts destroyed (n=10)	Nuts destroyed per tree	destroyed per tree
Apr-09	29	1.45	2	0.33	_	-	0.89
May-09	21	1.05	0	0.00	_	-	0.53
Jun-09	56	2.8	0	0.00	_	-	1.40
Jul-09	77	3.85	6	1.00	-	-	2.43
Aug-09	55	2.75	7	1.17	-	-	1.96
Sep-09	32	1.6	4	0.67	_	-	1.13
Oct-09	26	1.3	0	0.00	30	3	1.43
Nov-09	74	3.7	7	1.17	27	2.7	2.52
Dec-09	28	1.4	10	1.67	78	7.8	3.62
Jan-10	92	4.6	5	0.83	53	5.3	3.58
Feb-10	44	2.2	3	0.50	77	7.7	3.47
Mar-10	59	2.95	4	0.67	31	3.1	2.24
Apr-10	44	2.2	0	0.00	15	1.5	1.23
May-10	36	1.8	0	0.00	10	1	0.93
Jun-10	41	2.05	1	0.17	41	4.1	2.11
Jul-10	50	2.5	1	0.17	54	5.4	2.69
Aug-10	55	2.75	3	0.50	71	7.1	3.45
Sep-10	49	2.45	1	0.17	88	8.8	3.81
Oct-10	31	1.55	0	0.00	14	1.4	0.98
Nov-10	81	4.05	1	0.17	69	6.9	3.71
Dec-10	34	1.7	8	1.33	43	4.3	2.44
Jan-11	42	2.1	1	0.17	35	3.5	1.92
Feb-11	13	0.65	1	0.17	18	1.8	0.87
Mar-11	2	0.1	3	0.50	27	2.7	1.10
Apr-11	18	0.9	0	0.00	14	1.4	0.77
May-11	12	0.6	0	0.00	21	2.1	0.90
Jun-11	10	0.5	2	0.33	46	4.6	1.81
Jul-11	35	1.75	3	0.50	48	4.8	2.35
Aug-11	22	1.1	3	0.50	65	6.5	2.70
Sep-11	31	1.55	1	0.17	72	7.2	2.97
Oct-11	21	1.05	5	0.83	49	4.9	2.26
Nov-11	32	1.6	1	0.17	69	6.9	2.89
Dec-11	25	1.25	8	1.33	43	4.3	2.29
Jan-12	51	2.55	2	0.33	51	5.1	2.66
Feb-12	41	2.05	1	0.17	68	6.8	3.01
Mar-12	62	3.1	4	0.67	71	7.1	3.62
		0	verall me	an			2.2

Table 7. Number of coconuts consumed by Indian giant squirrelIn different forest ranges.

- Data not recorded

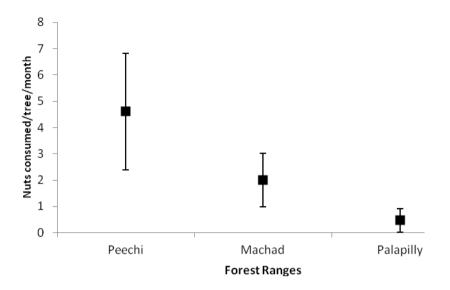


Fig. 19. Intensity of feeding on coconuts by Indian giant squirrel in three Forest Ranges of Thrissur District (n=36)

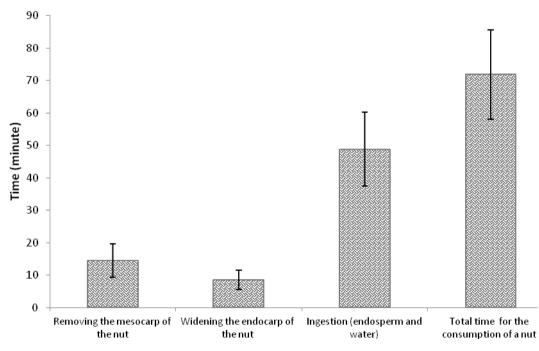


Fig. 20. Requirement of time for consuming a coconut by Indian giant squirrel (n=8).

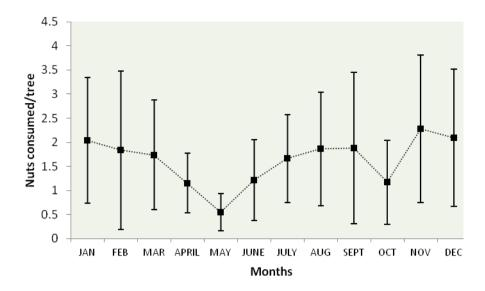


Fig. 22. Seasonal variation in the consumption of coconuts by Indian giant squirrel in Thrissur District (April 2009 to March 2012).

Other rodents namely Giant flying squirrel (*Petaurista philippensis*) (Plate 15) and house rat (*Rattus rattus*) also consumed tender coconuts by making a hole into the endocarp and mesocarp. But the openings had only a circumference of 13 ± 2.4 cm (n=25). Similar mode of attack was recorded in these two species, while consuming coconuts at Palappilly and Pariyaram Forest Ranges.

Vegetation in the periphery of Reserve Forest in Palappilly Forest Range is semievergreen, while other areas had moist-deciduous forest. Tree species, relative density and relative dominance are given in the Table 8, 9 and 10. It was observed that, availability of food in the forest limits was sufficient for Indian giant squirrel. Farmers became inactive in the coconut plantations due to the low price of the coconut. As the farming activities reduced the species entered the plantations and consumed coconuts.

SI.No.	Species	Relative Density (%)	Relative Dominance (%)
1	Xylia xylocarpa	35	25.39
2	Terminalia paniculata	11.25	21.18
3	Terminalia bellirica	3.75	19.76
4	Grewia tiliifolia	11.25	9.13
5	Calophyllum austroindicum	10	6.90
6	Ficus benghalensis	1.25	4.40
7	Lagerstroemia microcarpa	3.75	4.04
8	Briedelia roxburghiana	2.5	2.95
9	Terminalia alata	1.25	1.20
10	Cleistanthus collinus	3.75	1.10

Table 8. Density of trees in the periphery of the Reserve Forest in the study area (Peechi Forest Range).

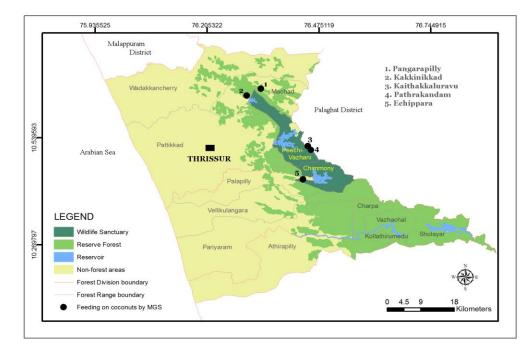


Fig. 21. Feeding of Malabar giant squirrel on coconuts was reported in Thrissur District.

11	Cassia fistula	1.25	1.07
12	Garuga pinnata	1.25	0.97
13	Careya arborea	2.5	0.78
14	Spendias indica	1.25	0.34
15	Sterculia guttata	1.25	0.31
16	Bauhinia malabarica	1.25	0.27
17	Bombax ceiba	2.5	0.08
18	Holarrhena pubescens	2.5	0.07
19	Calycopteris floribunda	1.25	0.03

Table 9. Density of trees in the periphery of the Reserve Forestin the study area (Machad Forest Range).

Sl.No.	Species	Relative Density (%)	Relative Dominance (%)	
1	Albizia odoratissima	1.47	27.03	
2	Bombax insigne	10.29	23.23	
3	Xylia xylocarpa	35.29	18.21	
4	Grewia tiliifolia	11.76	12.88	
5	Terminalia paniculata	17.65	5.08	
6	Holoptelea integrifolia	1.47	5.06	
7	Briedelia retusa	2.94	2.70	
8	Tectona grandis	2.94	2.00	
9	Cleistanthus collinus	8.82	1.86	
10	Stereospermum colais	5.88	1.51	
11	Dalbergia latifolia	1.47	0.43	

Table 10. Density of trees in the periphery of the Reserve Forest in the study area (Palappilly Forest Range).

Sl.No.	Species	Relative density (%)	Relative Dominance (%)
1	Hopea parviflora	7.35	22.49
2	Tetrameles nudiflora	2.94	22.45
3	Aphananthe cuspidata	7.35	13.08
4	Polyalthia coffeoides	7.35	7.38
5	Knema attenuata	1.47	5.70
6	Syzygium cumini	2.94	4.05
7	Calophyllum calaba	1.47	3.60
8	Lagerstroemia microcarpa	4.41	3.48
9	Elaeocarpus serratus	10.29	3.44
10	Xanthophyllum arnottianum	13.24	3.43
11	Antiaris toxicaria	1.47	1.62
12	Aporosa cardiosperma	1.47	1.62
13	Croton malabaricus	1.47	1.39
14	Baccaurea courtallensis	14.71	1.30
15	Schleichera oleosa	4.41	1.05
16	Pterospermum reticulatum	1.47	0.72
17	Hydnocarpus pentandra	4.41	0.70
18	Vitex altissima	2.94	0.60
19	Terminalia chebula	1.47	0.57
20	Memecylon umbellatum	1.47	0.44
21	Diospyros condolleana	1.47	0.40
22	Holigarna arnottiana	1.47	0.40
23	Diospyros buxifolia	2.94	0.08

3.1.5. Indian peafowl (Pavo cristatus Linnaeus) and other birds

The species is listed under Schedule I of Indian Wildlife Protection Act, 1972. Feeding of paddy by pea fowl and other birds namely rose-ringed parakeet (Psittacula krameri) and spotted dove (Streptopelia chinensis) was recorded in the District from Wadakkencherry Forest Range. The vegetation and terrain of this Range provided a suitable habitat for them. It mainly consumed paddy near the Chulannur Peafowl Sanctuary, Chulannur, central Kerala (Plate 17). On an average 47 % of paddy was consumed in the immediate fringe areas of the forest and loss of paddy was quantified as 1466.5±247.31 kg per ha. Feeding was recorded only when the paddy was ripened (Plate 16). Dusk (1600 hrs -1800 hrs) and dawn (0600 hrs - 1100 hrs) were the active hours in the field. Mode of consumption was by peeling off the rice from the plant with its beak and they were highly sensitive to the external sound at the time of feeding. Rose-ringed parakeet and spotted dove were active in the field during the noon hours (11.00 to 14.00 hrs). Awareness of wildlife laws was excellent among the local people. As the farmers (n=15) had only a vague knowledge on the economic loss due to the pea fowls and other birds, compensation was not claimed from the Kerala Forest Department. Damage of paddy estimated in four trials is presented in the Fig. 23.

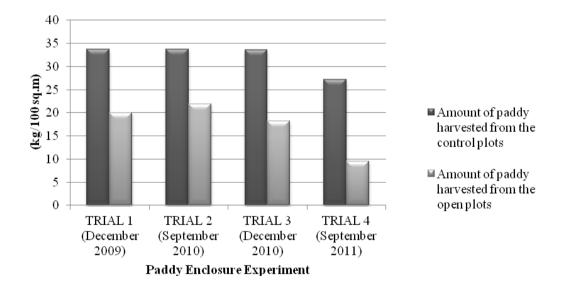


Fig. 23. Consumption of paddy by Indian peafowl and other birds near Chulannur Peafowl Sanctuary, central Kerala.



Plate 13. Malabar giant squirrel feeding on coconuts at Machad Forest Range.



Plate 14. Mode of attack on coconuts.



Plate 15. Giant flying squirrel damaged coconuts at Palapilly Forest Range.

3.1.6. Other crop raiders in the District

Bonnet macaque is distributed in all Forest Ranges in the Thrissur District. The menace was reported from the Forest Ranges namely Palapilly, Wadakkancherry and Machad. They mainly consumed banana (Plate 18), followed by jack fruit and mango. Damage to households was the main problem faced by the farmers in these ranges. Three troops each were reported from Wadakkancherry (troop strength, mean = 10.33 ± 2.08) and Palapilly Forest Ranges. Presence of sambar (*Rusa unicolor* Kerr) was reported in the crop field from the Forest Ranges namely Peechi (14%), Pattikkad (3%), Palapilly (3%), Vellikulangara (3%), Pariyaram (8%) and Charpa (3%). It entered the rubber plantation and did partial damage to the newly planted rubber. Browsing, stripping and fraying of barks are the main crop damage reported by deer (Gill, 1992).

3.1.7. Economic loss

Nine species of crops were damaged by wild animals in the District. The economic value of the crops damaged is described in the chapter on methods. The price of the crops varied during the period of the study. Except for rubber, all other crops were having only lower prices. In some years plantain fetched good prices. Price of the commodities collected from the Farm Information Bureau, Kerala during the period of study is given in the Table 11.

Sl. No.	Cash crops	Market price (Rs.) (Mean±SD)
1	Coconut	6.31 ± 3.15 per nut
2	Areca nut	88.3 ± 31.5 per kg
3	Rubber	170.72 ± 46.13 per kg
4	Banana (Nendra)	24.38 ± 4.63 per kg
5	Banana (Palayamthodan)	12.5 ± 2.85 per kg
6	Paddy	11.33 ± 3.03 per kg
7	Colocasia	20.5 ± 5.82 per kg
8	Tapioca	11.2 ± 2.74 per kg
9	Elephant yam	18.29 ± 2.71 per kg
10	Plantain (Nendra)	243.8 per plant
11	Plantain (Palayamthodan)	125 per plant

Table 11. Price of cash crops collected from the Farm Information Bureau, Kerala.

Asian elephant

The species mainly damaged perennial crops (coconut tree, arecanut tree and rubber tree) and plantains. Nutmeg, cocoa and oil palm were also damaged in the District, but these species were not considered for the potential loss estimation, due to the negligible number of trees damaged (<15 trees).

SI. No.	Species	Economic life period (Years)	Average yield per annum	Categorizati	Categorization		Potential value (Rs.)
1	Rubber tree	32	5.5 kg of dried rubber	Immature ph	ase	0-6	80.00
				Productive	Primary stage	7 – 19	23730.08
				phase	Secondary stage	20-32	11865.04
2	Coconut tree	60	75 coconuts	Immature phase		0-9	15.00
	ucc			Productive	Primary stage	10 - 34	23662.50
				phase	Secondary stage	35 - 60	11831.25
3	Areca nut tree	20	15 kg of nut	Immature phase		0-5	10.00
	ucc			Productive	Primary	6 – 13	19867.50
				phase	stage Secondary stage	14 – 20	9933.75

Table 12. Potential value of perennial crops damaged by Asian elephants in theThrissur District.

Table 13. Economic loss due to Asian elephants in the Thrissur District.

SI.No.	Forest Ranges	Loss (Rs. per annum)	Grama panchayaths	Potential loss (%)
1	Pattikkad	517451.4	Athirapilly	51.22
2	Charpa	515045.8	Kodassery	18.38
3	Pariyaram	477749.8	Panacherry	11.86
4	Palapilly	212024.6	Varandharapilly	10.63
5	Athirapilly	7887.5	Puthur	7.91
6	Peechi	5466.1		



Plate 16. Feeding on paddy by Indian peafowl near Chulannur Peafowl Sanctuary.



Plate 17. Paddy was consumed by Indian peafowl in the field.



Plate 18. Bonnet macaque damaged banana at Palapilly Forest Range.

Mean economic loss in the District was estimated as Rs. 17,35,625/- per annum. **Wild pig**

The species damaged plantains [Palayamthodan (52.27%) and Nendra (10.2%)], coconuts (26.03%), colocasia (4.6%), tapioca (4.4%) and elephant yam (2.6%). Rubber plants were also cultivated in the quadrats, but partial damage was recorded. Mean economic loss was estimated as Rs. 3,736/- per ha per annum. Maximum damage was reported from Panacherry grama panchayath (41%), followed by Thekkumkara (12%), Chelakkara (11%) and Madakkathara (9%) grama panchayaths. Economic loss was highest in Pattikkad Forest Range, followed by Machad and Palapilly Forest Ranges (Fig. 24).

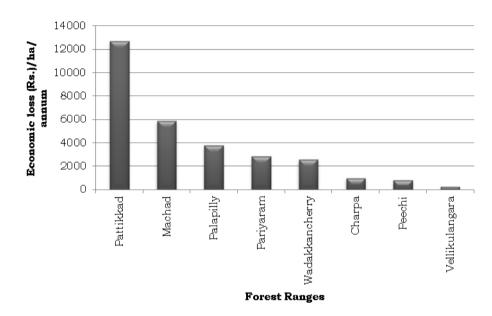


Fig. 24. Economic loss due to wild pig in different Forest Ranges.

Indian crested porcupine

It damaged coconuts (80.1%) and tapioca (19.9%). Mean economic loss was estimated as Rs. 615.47/- per ha per annum. Maximum damage was reported from Mattathur grama panchayath (34%), followed by Kondazhy (23%), Erumapetty (21%) and Kodassery (17%) grama panchayaths. Highest economic loss was in Vellikulangara Forest Range, followed by Wadakkancherry and Pariyaram Forest Ranges (Fig. 25).

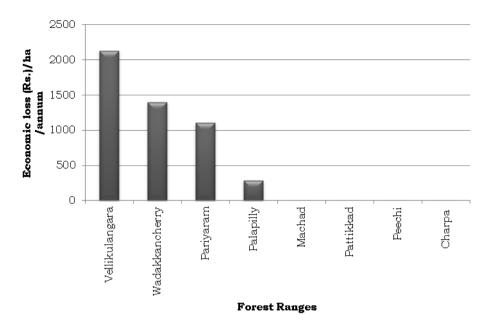


Fig. 25. Economic loss due to Indian crested porcupine in different Forest Ranges.

Indian giant squirrel

Feeding on coconuts was recorded in the Forest Ranges namely Peechi, Machad and Palapilly. Economic loss was calculated by multiplying the number of coconuts damaged in the quadrats, with its economic value @ Rs. 6.31/- per nut. Highest damage was recorded in Peechi Forest Range (Rs. 44,106.96/- per ha per annum), followed by Machad (Rs. 37,623.36/- per ha per annum) and Palapilly (Rs. 2,576.64/- per ha per annum). Mean economic loss per ha per annum was estimated as Rs. 28,102.32/-. Puthur grama panchayath (36%) had the highest damage, followed by Chelakkara (31%), Thekkumkara (31%) and Varandharapilly (2%) grama panchayaths.

Table 14. Economic loss of crops damaged by Indian giant squirrel in Thrissur District, Kerala, India (April 2009 – March 2012).

Forest Ranges	Economic loss per annum (Rs.)
Peechi	3528
Machad	3009
Palapilly	205
Mean economic loss per annum	2247

The market price of coconut in each month and nuts consumed per tree by the species were correlated. No significant correlation (except in Machad Forest Range) was observed between the market price of coconut in each month and nuts consumed per tree by the species. In Machad Forest Range, a slight negative correlation was reported, r = -0.301 (P < 0.1); whereas in Palapilly Forest Range, r = 0.08, (P > 0.1) and Peechi Forest Range, r = 0.184, (P > 0.1). The farmers frequently monitored the coconut plantations of Machad Forest Range and controlled the crop raid by throwing stones and producing sounds with metallic objects, when the price of coconut reached high (observed 3 times during the field visit). In Peechi and Palapilly Forest Ranges, farmers did not adopt any control measures during the field survey, though their mental approach was antagonistic towards this species.

Indian peafowl and other birds

The loss of paddy was quantified as 1466.5 ± 247.31 kg per ha in the immediate fringe areas of Chulannur Peafowl Sanctuary, Kerala. Economic loss was calculated by multiplying the quantity of paddy damaged; with its economic value @ Rs. 11.33 ± 3.03 per kg, which is estimated as Rs. 16,615.45/- per ha.

3.1.8. Factors affecting the crop damage

In central Kerala, Asian elephant did the highest economic loss to the farmers compared to other species of damaging crops. In order to find the variables associated with the occurrence of crop damage in the District, logistic regression analysis was carried out.

The variables selected for the analysis are stated as follows.

- 1. Altitude (m) Measured using GPS
- 2. Slope (angle) Recorded from Digital Elevation Model (DEM)
- 3. Aspect value Recorded from Digital Elevation Model (DEM)
- Canopy density Recorded by calculating the Normalized Difference Vegetation Index (NDVI)
- 5. Distance to river (m) Measured from toposheets
- 6. Distance to drainage (m) Measured from toposheets
- 7. Types of crop were recorded by the field visit
- 8. Distance to the human settlements from the area of crops damaged (m) Measured using GPS

Ten environmental variables were included in the logistic regression analysis and it showed that, only 5 independent variables are significant (P < 0.05), including the variable, distance to the river (m) from the crop damaged area (P < 0.1). Wald Statistic revealed that, slope and plantain cultivation were the only predictor variables, which influenced the crop raid. The model predicts the odds of the occurrence of crop damage is 11.336 times higher for the slope in the landscapes >5.895⁰ (62.5%) ($X^2 = 4.571$, P < 0.1) and 21.93 times higher for the plantain cultivation. Distance to the river from the area of attack had a crucial role, because most of the sites were the nearby areas of river (58.8%) ($X^2 = 3.348$, P < 0.1). Arecanut trees were also attracting the elephants during the encounter (70.6%) ($X^2 = 10.615$, P < 0.05). Though the plantains were cultivated in the immediate fringe areas of the forest, elephants preferred this cash crop (76.9%) ($X^2 = 9.791$, P < 0.05) and consumed.

Sl. No.	Variables	X^2	df	Sig.
1	Elevation	0.508	1	.476
2	Slope (angle)	4.571	1	.033
3	Aspect Value	1.054	1	.305
4	Distance to the drainage (m)	0.508	1	.476
5	NDVI Value	1.245	1	.265
6	Distance to the river (m)	3.348	1	.067
7	Distance to the human habitation (m)	6.026	1	.014
8	Plantain cultivation	15.077	1	.000
9	Coconut plantation	1.524	1	.217
10	Arecanut plantation	10.615	1	.001
	Overall Statistics	22.110	10	.015

Table 15. Variables considered in the logistic regression analysis.

SI. No.	Variable	В	S.E.	Wald Statistic (X ²)	df	Sig.	Odds ratio Exp(B)
1	Slope (angle)	2.428	1.457	2.779	1	0.044	11.336
2	Distance to the river (m)	-3.34	2.505	1.779	1	0.182	0.035
3	Distance to the human	-1.817	2.334	0.606	1	0.436	0.163
	habitation (m)						
4	Plantain cultivation	3.088	1.651	3.496	1	0.062	21.925
5	Arecanut plantation	2.397	1.618	2.193	1	0.139	10.989
	Constant	0.764	6.428	0.014	1	0.905	2.147

Table 16. Environmental variables in the logistic regression model.

Low slope = 1 (Reference category); High slope = 2

Distance to the river (low) = 1 (<3035 m) (Reference category); (High) = 2 (>3035)

Distance to the human habitation (low) = 1 (Reference category) (<100 m); High = 2 (>100)

Presence of plantain cultivation = 1; Absence = 0Presence of arecanut plantation = 1; Absence = 0

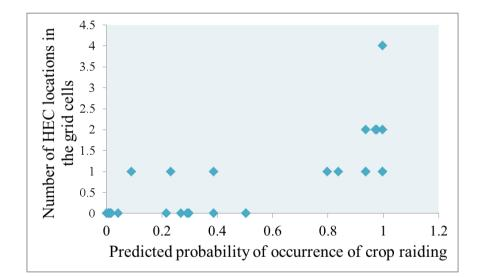


Fig. 26. The relationships between predicted probability of occurrence of crop raiding from the logistic regression model and number of HEC locations in 9 km² grid cells ($r_s = 0.773$, P < 0.01).

Slope of the landscape and plantain cultivation were the main parameter influenced the human-elephant interaction in the District. The result showed that, probability of damaging the crops is directly proportional to increase in the slope of landscape. Besides, elephants preferred plantains in the forest fringes. As the marginal farmers were cultivating these edible crops in the high slope (hilly) areas adjacent to the forest boundary, it attracted the elephants and exacerbated the conflicts. Cultivation of cash crops in the remote hilly areas also indicated the risks for encroachment and habitat degradation in the periphery of Reserve Forest. It was already ascertained that, increase of human population, developmental activities and encroachment of wildlife habitat for agriculture triggered the habitat fragmentation, which are the ultimate causes for human-elephant conflict (Choudhury, 2004; Leimgruber *et al.*, 2008).

3.2. Control measures

People were employing many methods to protect their crop from wild animals. Some of them were traditional methods and others newly introduced. Efficacy of the innovative methods like chilli-rope, chilli-brick, yellow-coloured plastic sheet fence and solar electric fence were evaluated during the study. Local people used crackers for deterring elephants as a usual practice.

3.2.1. Chilli-rope fence

Solar-electric fence and trench are the long-term remedial measures for preventing elephants from entering the human habitations and plantations. Introduction of short term remedial measures are quite relevant, especially in the areas, where crop damage by elephant is only once in a year. In this study, the efficiency of chilli-powder to prevent wild elephants from entering the crop fields in a tropical monsoon climate was evaluated as described in methods.

Chilli is highly sensitive to elephants and the results showed that, it could deter elephants from entering crop fields. Observations of elephant encounter are given in the Table 17. At Ayyampuzha, elephant raids were highest (n=10) followed by Athirapilly (n=4). No crop damage was recorded when this method was employed in these two areas. At Ayyampuzha, a solitary elephant was recorded (n=7) in the crop field and it was observed that the lone male walked along the side of the chilli-rope and entered into the crop field, where the rope ended and through the same route it returned to the forest without touching the chilli-rope. The experiment showed that the noxious smell of chilli-powder could deter elephants from the crop field up to 13 days even in the heavy monsoon season. The local people used crackers for deterring elephants as an alternate measure.

Table 17.	Chilli-rope exp	eriment conduc	ted at Athirapi	lly of Charpa	Forest Range and
	Ау	yampuzha of A	thirapilly Fore	st Range	

Date and time of elephant presence in the forest	Date of pasting the mixture on coir rope	Distance to the chilli-rope (m)	Remarks
		Athirapilly, Charpa	Forest Range
	14-06-11		
19-06-11 (10.30 pm)		500	Crackers deterred the elephant
	25-06-11		
29-06-11 (11.45 pm)		0	Elephants did not enter into the plot, but just stood

			near the chilli rope
	01.07.11		-
	01-07-11 16-07-11		
21-07-11 (03.00 am)		200	Trumpeting of elephants heard from the forest
	28-07-11		
	04-08-11		
01-09-11 (11.00 pm)	15-08-11	700	Elephants did not enter into the crop field
	00.00.11		
	09-09-11 02-10-11		
	Ауу	ampuzha, Athir	apilly Forest Range
	29-06-11		
02-07-11 (10.30 pm)		0	Crackers deterred the elephant
04-07-11 (11.45 pm)		0	Chilli-rope deterred the elephant
05-07-11 (02.00 am)		750	Crackers deterred the elephant
	06-07-11		
11-07-11 (12.45 am)		0	Elephants did not enter into the plot, but just stood
			near the chilli rope
13-07-11 (01.00 am)		0	-do-
15-07-11 (03.00 am)		0	-do-
19-07-11 (03.00 am)		0	As the mixture was completely wiped off from the
			rope due to heavy rain, elephant destroyed the chilli- rope and entered into the crop field and consumed jackfruit
	20-07-11		
27.07.11.(11.00 pm)	25-07-11	0	Elephant walked along the side of the chilli-rope and
27-07-11 (11.00 pm)		0	entered into the crop field where the chilli-rope ended
			and through the same route it returned to the forest after consuming jackfruit.
			arter consuming jacknutt.
	29-07-11 04-08-11		
06-08-11 (12.00 am)	0.0011	500	Crackers deterred the elephant
	17-08-11		
01-09-11 (11.00 pm)		700	-do-
	11-09-11		
	15-10-11		

During rains, the application of the chilli-engine oil mixture on the rope must be done in every week, in order to keep the smell of chilli powder on the rope. Materials used in this preventive method are easily available and inexpensive. Used diesel engine oil helps to enhance the efficiency, by producing additional smell of smoke and viscosity. Continuous



Plate 19. Preparation of the chilli-engine oil mixture



Plate 20. Smearing the coir rope with the mixture

application of chilli-rope is not advisable, because the elephants will habituate to the shortterm control measure.

3.2.2. Chilli-dung brick experiment

Chilli-dung brick was not a good control measure to deter the elephants from the crop field. The elephants entered into the cultivated land, immediately after the chilli-dung bricks were burned (Table 18). On an average 151 ± 26.96 minutes were needed to burn single chilli-dung brick (n=10). As the moisture content was high due to monsoon season, bricks were fired several times for producing the smoke.

Date and time of burning chilli-dung brick	Date and time of elephant presence in the forest	Distance to the chilli-dung brick (m)	Remarks
01-05-10 (08.00 pm)	01-05-10 (02.00 am)	0	Crackers deterred the elephants.
06-09-10 (08.30 pm)	06-09-10 (12.00 am)	200	Crackers deterred the elephants.
	06-09-10 (11.00 pm)	0	Crackers deterred the elephants. They entered the field immediately after the chilli-dung brick was burned.
	18-09-10 (12.00 am)	0	Trumpeting of elephants heard from the forest.
18-09-10 (07.00 pm)	21-10-10 (12.00 am)	0	Elephants were damaging crops in the field and crackers deterred them.
21-10-10 (07.00 pm)	03-11-10 (11.00 pm)	0	Elephants were damaging crops in the field and crackers deterred them.
04-11-10 (07.00 pm)	-	_	-

Table 18. Chilli-dung brick experiment conducted at Athirapilly, Charpa Forest Range

3.2.3. Yellow-coloured plastic sheet fence

Yellow plastic sheet is an effective control measure to deter the wild herbivores namely wild pig, sambar and Indian crested porcupine (Plate 24). This innovative method was commonly seen in Pariyaram Forest Range of Chalakudy Forest Division. Bright coloured sheet was observed in this Range, which could be easily sighted by the herbivores, even in the dark hours. Percentage of encounter was high (73.33%) in the open area, where this control measure was not employed, which was having an economic loss of Rs. 5,908/-per ha. Within the fenced plots, the percentage of encounter was less (10%) without any

economic loss. As the terrain did not support at a certain point of the sheet (<5 feet in height), presence of sambar was recorded (n=3) in the crop field by jumping over the fence. Luckily, no crop damage reported.

Practicing of yellow-coloured plastic sheet fence in Pariyaram Forest Range was recorded in the newly planted rubber plantation, in order to deter the opportunistic crop raiders, especially the wild pig and sambar. White-coloured plastic sheet also revealed positive result to deter wild pig (Gopakumar *et al.*, 2012). This innovative remedial measure was known to prevent the entry of wild animals to crop field and the study area was selected in a private land (fringe areas of the forest) having mixed cultivation. Yellow-coloured plastic sheet (6 feet height) was employed in the boundary of a cultivated land, spanning an area of 8,000 m² (2 acre). Overall expenditure of the experiment, including the cost of a sheet and its installation charge was Rs. 15,000/- in the year 2009, which was paid by the farmer of the respective cultivate land.

3.2.4. Solar electric fence

In Palapilly Forest Range, presence of wild animals was not recorded within the fence. Fifty per cent of encounter was reported in the Reserve Forest, mainly by sambar and wild pig, where this method was employed. In the Peechi Forest Range, 33.33 % of encounter was reported from Reserve Forest; whereas, 100 % of encounter was recorded within the fence and consumed the edible cash crops.

Solar electric fence is an expensive and effective control measure (Angst, 2001) for all species of wild animals to human habitations. This non-fatal method was introduced to keep different types of mammals (Lokemoen *et al.*, 1982) and to deter the elephants from plantations in Malaysia (Blair *et al.*, 1979). High voltage current produced by the energizer from the solar panel passing through the iron wire as a pulsating manner, deters them without any harm to their life (Webb *et al.*, 2009). This method will bring ecological side effects, when the wildlife population is isolated in a particular region (Thouless and Sakwa, 1995). The estimated cost for installing a unit was around Rs. 1,75,000/- per km in the year 2012 in Kerala. In both locations of the study area, just prior the installation, farmers were facing huge economic loss due to the crop raiders. As the economic value of rubber was high, largescale farmers adopted this control method only for protecting the rubber plants in Palapilly Forest Range. In such areas, workers had a keen interest to maintain the fence. No maintenance of the fence was done in the Peechi Forest Range and the system was not



Plate 21. Preparation of chilli-dung brick



Plate 22. Chilli-dung bricks



Plate 23. Burning of chilli-dung brick

functioning properly after 2 weeks of installation. Intrusion of wild pig and sambar to the crop fields was recorded through the damaged fence. Electric fence is an effective barrier against the crop raiders, if it is properly maintained (Kioko *et al.*, 2008). In Peechi Forest Range, the Kerala Forest Department gave the duty of maintenance of the fence to the local people, but nobody was interested and the two groups were blaming each other. This problem can be rectified by giving contracts to the agencies who have installed the fence at least for the initial years.

Mitigation measures adopted	Forest Range	Targeted species
Watch and ward	All Forest Ranges	All crop raiding species
Crackers	- do -	- do -
Sound with metallic objects	Vellikulangara, Pariyaram	Wild pig and sambar
Dogs	Peechi, Wadakkencherry	Asian elephant and Indian peafowl
Trench	Kollathirumedu, Sholayar	Asian elephant
Cable wire	Wadakkencherry, Pattikkad, Peechi, Machad, Vellikulangara, Palappilly, Pariyaram	Wild pig
Bright coloured clothes	Wadakkencherry, Vellikulangara	Wild pig and Indian peafowl
Spot light	Pattikkad, Pariyaram, Peechi, Palappilly, Charpa	Asian elephant
Loud speaker	Pariyaram	Wild pig, sambar and Asian elephant
Fences		•
a. Stone fence (small)	Palappilly, Pariyaram, Charpa	Wild pig and sambar
b. Barbed fence with concrete bar	Wadakkencherry, Pattikkad	Wild pig, Indian crested porcupine and sambar
c. Yellow coloured plastic sheet	Pariyaram	Wild pig and sambar
d. Bamboo fence	Wadakkencherry	Wild pig and Indian crested porcupine
e. Fish net	All Forest Ranges	Wild pig and sambar
f. Areca nut sheath fence	Peechi	Wild pig, sambar and Indian crested porcupine
g. Electric fence	Peechi, Palappilly, Pariyaram, Athirappally, Kollathirumedu, Sholayar	Asian elephant
	adopted Watch and ward Crackers Sound with metallic objects Dogs Trench Cable wire Bright coloured clothes Spot light Loud speaker Fences a. Stone fence (small) b. Barbed fence with concrete bar c. Yellow coloured plastic sheet d. Bamboo fence e. Fish net f. Areca nut sheath fence	adoptedForest KangeWatch and ward Crackers Sound with metallic objects DogsAll Forest Ranges - do - Vellikulangara, Pariyaram Peechi, WadakkencherryTrench Cable wireKollathirumedu, Sholayar Wadakkencherry, Pattikkad, Peechi, Machad, Vellikulangara, Palappilly, PariyaramBright coloured clothes Spot lightWadakkencherry, Vellikulangara Pattikkad, Pariyaram, Peechi, Palappilly, CharpaLoud speakerPalappilly, CharpaFences a. Stone fence (small) b. Barbed fence with concrete bar c. Yellow coloured plastic sheet d. Bamboo fencePalappilly, Pariyaram, Charpa Wadakkencherry, PattikkadFences a. Stone fencePalappilly, Pariyaram, Charpa Wadakkencherry, PattikkadFences a. Stone fence (small) b. Barbed fence with concrete bar c. Yellow coloured plastic sheetPalappilly, Pariyaram, Charpa Wadakkencherry, PattikkadFences a. Stone fencePalappilly, Pariyaram, Charpa Wadakkencherry, Pattikkadg. Electric fencePeechi, Palappilly, Pariyaram, Athirappally, Kollathirumedu,

Table 19. Traditional measures adopted by the marginal farmers for controlling
the crop damage.

3.3. Conservation attitudes

Conservation attitudes of the affected farmers were collected through a questionnaire survey as described in the method. Human-wildlife conflict being a social issue, attitude of local people is critical to solve or mitigate the problem.

Maximum houses were surveyed from Wadakkencherry Forest Range (28.57%), followed by Pattikkad Forest Range (19.05%). Thirteen Panchayaths were included for the survey and most of the settlements were clustered (78.57%) and the others were spread out (27.43%). Type of the nearby vegetation was moist deciduous (52.86%), riverine (10%) and plantations (37.14%) of teak, rubber, acacia, eucalyptus and cashew. The survey covered 6 Forest Ranges and 13 Panchayaths (Table 20).

Sl. No.	Forest Ranges	Panchayaths surveyed
1	Wadakkencherry	Kondazhy, Panjal, Mundathikode and Avanoor
2	Machad	Chelakkara, Mullurkkara and Thekkumkara
3	Pattikkad	Madakkathara, Pananchery and Thrissur Corporation
4	Palappilly	Varandarapilly
5	Vellikulangara	Mattathoor
6	Pariyaram	Kodassery

Table 20. Panchayaths surveyed from different Forest Ranges

3.3.1. Demography

Both males (76.67%) and females (23.33%) responded to the structured questionnaire survey and all of them had the age limit between 30 - 60 years and most of them were permanent residents of the area (82.86%). Educational status revealed that, 33.33 % of the respondents attended lower primary school and upper primary school (43.33%). Twelve per cent passed the SSLC examination and 9.5 % of the people underwent higher studies. Only 1.9 % of the respondents were illiterates. Well is the main source of drinking water (99%) and they depended the forests only for fuel wood collection (51.43%).

3.3.2. Cultivation

Majority of the cultivators had 1-2 acres of land and they mainly cultivated coconut (95.71%), plantain (85.24%), rubber (62.38%), areca nut (37.14%), tubers (20.48%), vegetables (8.57%) and paddy (11.42%). Other crops cultivated include cocoa, pineapple, turmeric and nutmeg (7.14%). They reported that, areca nut trees were less prone to the attack



Plate 24. Yellow plastic sheet fence at Pariyaram Forest Range



Plate 25. Solar electric fence at Kollathireumedu Forest Range

of wild animals, except elephants. Rubber cultivation was preferred in the marginal areas, as its market price reached highest during the study period.

3.3.3. Crop damage

Wild pig did the maximum damage in the District, whereas, Asian elephants did only seasonal damage in the crop fields. Other wild animals doing damage were included Indian crested porcupine, Indian giant squirrel, Indian giant flying squirrel, bonnet macaque and Indian peafowl. Pea fowls did extensive damage in the paddy field of Wadakkencherry Forest Range and consumption of coconuts by Indian giant squirrel was reported only from Peechi, Machad and Palappilly Ranges. Toddy cat damaged cocoa in Pariyaram Forest Range (n=2).

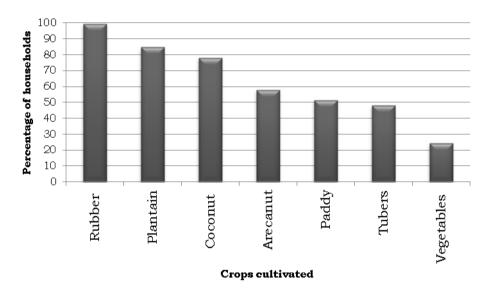


Fig. 27. Crops preferred by the marginal farmers in Thrissur District.

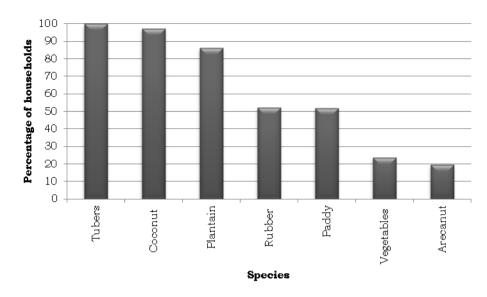


Fig. 28. Crops vulnerable to damage by wild animals in Thrissur District

3.3.4. Cattle-lifting

Twenty per cent of the respondents reported cattle-lifting and the predators involved in the attack were leopard (14.29%), wild dog (1.9%), stray dog (1.43%) and Indian rock python (2.86%). Leopard attack on cattle was recorded from Peechi, Pattikkad, Palappilly, Vellikulangara and Pariyaram Forest Ranges. Presence of wild dog as a predator was recorded from Peechi and Pattikkad Forest Ranges. Indian rock python attacked poultry in Wadakkencherry and Pattikkad Forest Ranges. Their presence was observed in the areas adjacent to the river, originated from Peechi-Vazhani Wildlife Sanctuary. Thirty five per cent of the respondents received compensation from the Kerala Forest Department. No human casualties were reported in the questionnaire survey.

3.3.5. Social dimension

As the main occupation of the respondents was agriculture, both men and women took the responsibility for the control of various resources such as land, crop, etc. Land tenure system showed that, 94.29 % of the marginal farmers had 'Pattayam' (land having legal documents). The survey revealed that, nobody followed the local beliefs and taboo systems regarding wildlife. It is estimated that, 35.6 ± 16.99 per cent of the annual income of the farmers was lost due to the crop damage by wild animals. Awareness on wildlife laws was excellent among all the farmers (n=210) and the local attitude towards crop damage was very severe. They believed that, conservation of wildlife is an inevitable factor for a sustainable environment (n=167), but the government should take the responsibility of the protection of crops from wildlife attacks (n=188). According to many, hunting is an appropriate method



Plate 26. Solar electric fence: If maintained properly an effective method to stop wild animals

suggested for mitigating conflict on the herbivores' having high fecundity (n=151). Delay in sanctioning the compensation from the Kerala Forest Department also made them hostile (n=99).

Due to the stringent Wildlife Protection Act and media coverage, support of local people towards wildlife conservation increased. Knowledge on wildlife laws and conservation issues were good among the farmers. While visiting the houses, they cooperated with us and clearly answered all the questions. As the farmers felt difficulty to answer the economic loss per year in terms of Rupees, the question was limited to the percentage loss per year. It was observed that, when the farmers who acquired the cultivating land without Pattayam was approached, they reacted in a hostile manner because, legally these farmers cannot claim compensation. Many farmers did not claim compensation from the Kerala Forest Department, as they ignored the actual loss occurred due to wild animals. Immediate sanctioning of compensation was also suggested by them. Shooting of problematic wild pig in the crop field was permitted by the Kerala Forest Department in the year 2012. But due to the strict stipulations and procedures prior to the shoot, nobody could use this opportunity. Such approaches adversely affected the interaction between local people and wildlife officials.

3.3.6. Predicting the potential areas of crop loss

Twelve priori models were prepared for predicting the potential areas of crops loss, including a global model with 12 explanatory variables. The variables namely - extent of the agriculture land, distance to Reserve Forest and age of the respondents were influencing the crop damage. Mean estimated probabilities of crop loss for households around the Reserve Forest was 0.36 (S.E. = 0.007, range 0 - 0.54) and the households located near the Vazhani and Peechi reservoirs have higher risks of damaging crops. All the surveyed areas were affected with crop damage, except Varandharapilly and Madakkathara regions. As Varandharapilly of Palapilly Forest Range was occupied with monoculture plantations and Madakkathara of Pattikkad Forest Range located near the township area, farmers reported only a negligible amount of loss from there. Intensity of crop loss also reached highest in Vellikulangara, Randukai and Vettilappara of Pariyaram Forest Range (Fig. 29). The Vazhachal Forest Division was completely omitted from sampling due to monoculture plantations and negligible settlements.

Sl. No.	Models		
G. distrf+e	G. distrf+elev+ncrop+land+nwildsps+agripract+settle+age+sex+edu+occup+timraidbeha		
1	distrf + elev		
2	distrf + ncrop		
3	distrf + land		
4	distrf + nwildsps		
5	land + ncrop + nwildsps		
6	land + agripract		
7	elev + ncrop		
8	settle + $age + sex + edu + occup$		
9	distrf + nwildsps + timraidbeha + agripract		
10	distrf + ncrop + land + agripract		
11	elev + nwildsps		
12	distrf + land + age		

Table 21. Models included in the model sets for crop loss.

Note: land=Extent of the agriculture land, agripract=Agricultural practice, elev=Elevation, ncrop=Number of crops cultivated, distrf=Distance to Reserve Forest, nwildsps=Number of wildlife species, settle=Nature of settlement, age=Age of the respondent, sex=sex, edu=Educational qualification, occup=Occupation of the respondent, timraidbeha=Time of raiding behaviour, G refers to global model.

	Model	12
		$w_i = 1$
	Intercept	-4.399(2.587)
1	Extent of the agriculture land	0.96(1.38)
2	Agricultural practice	NA
3	Elevation	NA
4	Number of crops cultivated	NA
5	Distance to Reserve Forest	-0.009(0.002)
6	Number of wildlife species	NA
7	Time of raiding behaviour	NA
8	Nature of settlement	NA
9	Age of the respondent	0.78(0.18)
10	Sex	NA
11	Educational qualification	NA
12	Occupation of the respondent	NA
	Model AICc	1319.259

Table 22. Best model and coefficients for predicting the crop loss around the Reserve Forest of Thrissur District.

Note: Standard errors in brackets and top-ranked model is shown, wi is the AICc model weight, NA - Not Applicable

3.3.7. Newspaper media reports

Media is playing an inevitable role among the local people with respect to humanwildlife conflict. Reporting the news regarding the conflicts produce awareness among the local people towards the wildlife. They did not feel any hesitation to inform the highest forest

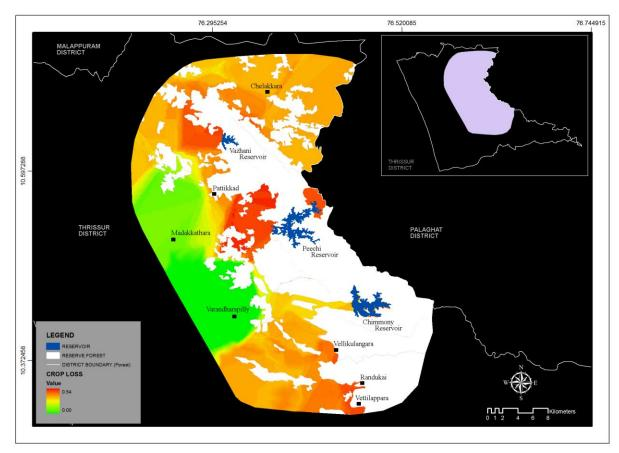


Fig. 29. Potential areas of crop damage around the Reserve Forest of Thrissur District.

officials about the encounter of any wildlife species to human habitations. They demanded the officials to capture and translocate these animals to other forest areas.

Newspaper reports were collected from 1st January 2009 to 31st March 2012. Overall, 44 crop damage issues were reported in the newspaper media during the study period. Asian elephant had the maximum coverage, followed by wild pig. As the elephants encountered in the crop field and did extensive damage on cash crops, the news was occupied even in the urban and rural news pages. Most of the reports focused on poaching and minimal compensation schemes for damaging crops by wild animals.

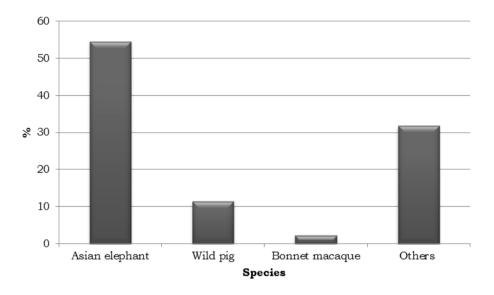


Fig. 30. Media reports on crop damage by wild animals in Thrissur District, Kerala (n=44).

4. DISCUSSION AND RECOMMENDATIONS

Seven species of wild animals are damaging crops in Thrissur District and they are Asian elephant, wild pig, Indian crested porcupine, Indian giant squirrel, Indian peafowl, sambar and bonnet macaque. During the study period, Asian elephant did the highest crop damage (Rs. 17,35,625/- per annum). Wild pig and Indian crested porcupine are distributed in all Forest Ranges. Mean economic loss is estimated as Rs. 3,736/- per ha per annum and Rs. 615.47/- per ha per annum respectively. Activity of Indian crested porcupine was recorded maximum in Vellikulangara Forest Range. Feeding of Indian giant squirrel on tender coconuts is reported for the first time in Kerala and this behaviour was recorded in the Forest Ranges adjacent to Wildlife Sanctuaries in Thrissur District. Highest damage was documented in Peechi Forest Range (Rs. 3,528/- per annum), followed by Machad (Rs. 3,009/- per annum) and Palapilly (Rs. 205/- per annum). Mean economic loss per annum was estimated as Rs. 2,247/-. Indian peafowl and other birds did extensive damage on the paddy near Chulannur Peafowl Sanctuary, Kerala. Loss of paddy was estimated as Rs. 16,615.45/- per ha.

Human-wildlife interactions in Thrissur District are influenced by the price of the commodities. Though the availability of food within the forest limits was sufficient, cultivating coconut trees in the immediate forest fringes lured the Indian giant squirrel to coconut plantations. As the price of coconut decreased, farmers were not concerned its productivity and reduced their activity in farm lands. This approach ultimately encouraged this species to feed on coconuts. For the marginal farmers, 36 % of the annual income was lost due to the crop raiders. Predicted crop loss was reported maximum from the crop fields adjacent to Peechi and Vazhani reservoirs and Pariyaram Forest Range. Immediate sanctioning of ex-gratia is a feasible method to mitigate the human-wildlife conflicts.

Chilli-rope and chilli-brick were already proved successful in African conditions against the crop raiding elephants. Chilli-rope is found to be an effective short term remedial measure to prevent elephants from entering crop fields in the tropical monsoon condition of Thrissur District. But, burning of chilli-brick was not an effective control measure due to the unexpected encounter of elephants in the crop field. In Africa, the farmers were burning chilli-bricks when they find elephants from a long distance in the Savannah plains. The terrain thick of forest areas in Kerala does not allow sighting of elephants far away before to damaging the crops. Yellow-coloured plastic sheet fence is an innovative method and proved





Plate 27. Leaflet produced for the benefit of farmers



Plate 28. Newspaper reports on the study

to be a good control measure for the frequent crop raiders like wild pig. Solar electric fence is a good control method for all crop raiders, if it is properly maintained.

As the human-wildlife encounters were highly published by the newspapers and visual media, all such incidents were reported with photographs. Awareness on wildlife laws was excellent among the local people and their attitude towards the wildlife species has changed. Crop damage by wild animals is a reality and humans have to live with this problem as happened in the yester years. Crop damage is happening depending on the crop pattern and the location of the agricultural fields. Accurate population assessment of wild animals like elephant, wild boar, Indian porcupine, sambar, spotted deer and gaur is a must to evolve management options. The mitigation measures are of two ways - short term measures and long term measures. Short term measures include construction of electric fences with energizers in problem areas. Local communities should be advised to avoid planting cash crops in the fringe areas of the forests. Maintaining the availability of drinking water in the forest during summer, either by constructing check dams or by providing artificial water holes is a must. Sanctioning of subsidy and bank loans to the farmers for constructing preventive measures against crop raiding animals is to be initiated. Steps must be initiated to release the compensation within a reasonable time limit. Control of fire is an important measure to prevent the large scale movement of wild animals from the forest to agriculture areas.

Long term measures are (1) relocating the isolated villages within the forest areas to outside, (2) ensuring the availability of fodder to elephants during summer months, (3) planting of species like bamboo and reed. Compensation for damages due to wildlife is not a permanent solution to the problem. However, timely action for compensating the loss will help in building up support to the conservation efforts.

The habit of elephants undergoes considerable change due to the interaction with humans. Human intervention in the forest, shortage of food within the forest limits due to agricultural expansion, cultivation of crops like plantains, coconut, areca nut, jack fruit in the fringe areas of the forest and raising of monoculture plantations are the main reasons for human-elephant conflict. It was reported that higher palatability and nutritive value are the reasons for preferring cultivatable crops, compared to the wild plants (Sukumar, 1985).

No settlements or human enclosures are recorded in the Thrissur District with severe crop damage as in Wayanad District. As the market price of rubber is increasing, farmers are trying to cultivate rubber even in the remote and hilly areas. This has put considerable pressure on wild areas lying adjacent to forest and the tendency to encroach the forest land is severe. This trend will increase the human-elephant conflict. Concentrated efforts are needed to reduce the human-elephant conflict, so that the elephants are conserved.

5. ACKNOWLEDGEMENTS

We are thankful to Director, Dr. K.V. Sankaran, Kerala Forest Research Institute for providing necessary facilities for the study. Forest officials of Thrissur District and farmers in the fringe areas of the forest gave all co-operation needed for the study.

6. REFERENCES

- Ali, R., Mahdi, F. and Khan, M.F. 2003. Estimation of rodent damage on coconut plantations and sugarcane in Sindh. *Pakistan Journal of Biological Science*, 6(12): 1051-1053.
- Alkon, P.U. and Saltz, D. 1985. Patterns of crested porcupine (*Hystrix indica*) damage to cultivated potatoes. *Agriculture, Ecosystems and Environment*, 14(3): 171-183.
- Altman, J. 1974. Observational study of behaviour: Sampling method. *Behaviour*, 49: 227-267.
- <u>Amici</u>, A., <u>Serrani</u>, F., <u>Rossi</u>, C.M. and Primi, R. 2011. Increase in crop damage caused by wild boar (*Sus scrofa* L.): the "refuge effect": Biomedical and Life Sciences, Agronomy for Sustainable Development, DOI: 10.1007/s13593-011-0057.
- Angst, C. 2001. Electric fencing of fallow deer enclosures in Switzerland a predator proof method. *Carnivore Damage Prevention News*, 3: 8-9.
- Anitha, V. and Muraleedharan, P.K. 2002. Study of social and economic dependencies of the local communities on protected areas-A case of Peechi-Vazhani and Chimmony wildlife sanctuaries: KFRI Research report No. 240. Kerala Forest Research Institute, Peechi.
- Anthony, B.P., Scott, P. and Antypas, A. 2010. Sitting on the Fence? Policies and Practices in Managing Human-wildlife Conflict in Limpopo Province, South Africa. *Conservation and Society* 8(3): 225-240.
- Athreya, V.R., Odden, M., Linnell, J. D. C. and Karanth, K. U. 2011. Translocation as a tool for mitigating conflict with leopards in human-dominated landscapes of India. *Conservation Biology*, 25(1): 133–141.
- Athreya, V.R., Thakur, S.S., Chaudhuri, S. and Belsare, A.V. 2004. A study on man-leopard conflict in the Junnar Forest Division, Pune District, Maharashtra. *Wildlife Protection Society of India and Maharashtra Forest Department*. 70 p.
- Awadhesh, K. and Solanki, G.S. 2009. Cattle-Carnivore Conflict: A Case Study of Pakke Tiger Reserve in Arunachal Pradesh, India: *International Journal of Ecology & Environmental Sciences*, 35(1): 121-12.
- Baskaran, N., Balasubramanian, M., Swaminathan, S. and Desai, A.A. 2010. Feeding ecology of Asian elephant *Elephas maximus* Linnaeus in the Nilgiri Biosphere Reserve, Southern India. *Journal of Bombay Natural History Society*, 107: 3-13.

- Baskaran, N., Kannan, G. and Anbarasan, U. 2006. Resolving Human Elephant Conflict In Theni Forest Division, Tamil Nadu, *Southern India*. Asion Nature Conservation Foundation, Indian Institute of Science, Bangalaore.
- Berger, K.M. 2006. Carnivore-livestock conflicts: Effects of subsidized predator control and economic correlates on the sheep industry. *Conservation Biology*, 20: 751–761.
- Bist, S.S. 2002. An overview of elephant conservation in India. Indian Forester, 128: 127.
- Blair, J.A.S., Boon, G.G. and Noor, N.M. 1979. Conservation or cultivation: The confrontation between the Asian elephant and land development in peninsular Malaysia. Land Development Digest, 2: 27-59.
- Borges, R.M 1993. Figs, Malabar Giant Squirrels, and Fruit Shortages within Two Tropical Indian Forests; *Biotropica*, 259(20): 183-190.
- Borges, R.M. 1992. A nutritional analysis of foraging in the Malabar giant squirrel (*Ratufa indica*). *Biological Journal of the Linnean Society*, 47: 1–21.
- Breitenmoser, U. 1998. Large predators in the Alps: the fall and rise of man's competitors. *Biological Conservation*, 83: 279-289.
- Brown, D.E. and Conover, M.R. 2008. How people should respond when encountering a large carnivore: opinions of wildlife professionals. *Human-Wildlife Conflicts*, 2(2): 194-199.
- Bulte, E. and Rondeau, D. 2007. Compensation for wildlife damages: Habitat conversion, species preservation and local welfare. *Journal of Environmental Economics and Management*, 54: 311-322.
- Bulte, E.H. and Rondeau, D. 2005. Research and management viewpoint: Why compensating wildlife damages may be bad for conservation: *Journal of Wildlife Management*, 69(1): 14-19.
- Burnham, K.P. and Anderson, D. 2002. Model selection and multimodel inference. A practical information theoretic approach. Springer-Verlag, New York.
- Cai, J., Jiang, Z., Zeng, Y., Li, C. and Bravery, B.D. 2008. Factors affecting crop damage by wild boar and methods of mitigation in a giant panda reserve. European Journal of Wildlife Reserve, 54: 723-728.
- Chakravarthy, A.K., Girish, A.C. and Sridhara, S. 2006. Pest status of the Indian crested porcupine, *Hystrix indica*. In Vertebrate pests in agriculture: The Indian scenario (Ed. Shakunthala Sridhara), pp. 287-300. Jodhur Publishers, India.

- Chauhan, A and Pirta, R.S. 2010. Socio-ecology of Two Species of Non-Human Primates, Rhesus Monkey (*Macaca mulatta*) and Hanuman Langur (*Semnopithecus entellus*), in Shimla, Himachal Pradesh: *Journal of Human Ecology*, 30(3): 171-177.
- Chauhan, N.P.S., Barwal, K.S. and Kumar, D. 2009. Human-wild pig conflict in selected States in India and mitigation strategies. *Acta Silv. Lign. Hung*, 5: 189-197.
- Chelliah, K., Kannan, G., Kundu, S., Abilash, N., Madhusudan, A., Baskaran, N. and Sukumar, R. 2010. Testing the efficacy of a chilli–tobacco rope fence as a deterrent against Crop- raiding elephants: *Current Science*, 99(9): 1239-1242.
- <u>Chhangani</u>, A.K., Robbins, P. and <u>Mohnot</u>, S.M. 2008. Crop raiding and livestock predation at Kumbhalgarh Wildlife Sanctuary, Rajasthan India: *Human Dimensions of Wildlife*, 13(5): 305-316.
- Choudhury, A. 2004. Human-elephant conflicts in Northeast India. *Human Dimensions of Wildlife*, 9: 261-270.
- Christopher, G. 1998. Studies on man-wildlife interactions in Peppara Wildlife Sanctuary and adjacent areas, Trivandrum District, Kerala. Ph.D. Thesis. FRI (Deemed) University, Dehra Dun.
- Conover, M.R. 2002. Resolving human-wildlife conflicts: The science of wildlife management. Lewis Publishers. 418 p.
- Cottam, G., and Curtis, J.T. 1956. The use of distance measures in phytosociological sampling: *Ecology*, 37(3): 451-460.
- Cotton, W. 2008. Resolving conflicts between humans and the threatened Louisiana black bear. *Human–Wildlife Conflicts* 2(2):151–152.
- Dar, N.I., Minhas, R.A., Zaman, Q. and Linkie, M. 2009. Predicting the patterns, perceptions and causes of human–carnivore conflict in and around Machiara National Park, Pakistan. *Biological Conservation*, 142(10): 2076-2082.
- Davies, T. E., Wilson, S., Hazarika, N., Chakrabarty, J., Das, D., Hodgson, D. J. and Zimmermann, A. 2011. Effectiveness of intervention methods against crop-raiding elephants. *Conservation Letters*, 4: 346–354.
- Devi, O.S. and Saikia, P.K. 2008. Human-monkey conflict: A case study at Gauhati University Campus, Jalukbari, Kamrup, Assam. *ZOOS' Print Journal*, 23(2): 15.
- Di Fonzo, M.I. 2007. Determining correlates of Human-elephant conflict reports within fringe villages of Kaziranga National Park, Assam; PhD. Thesis, University of London and The Diploma in Imperial College: 2-47.

- Dublin, H.T. and Hoare, R.E. 2004. Searching for Solutions: The Evolution of an Integrated Approach to Understanding and Mitigating Human–Elephant Conflict in Africa. *Human Dimensions of Wildlife*, 9: 271–278.
- Easa, P.S. and Sankar, S. 2001. Study on man-wildlife interaction in Wayanad Wildlife Sanctuary. KFRI Research Report 166. Kerala Forest Research Institute, Peechi.
- Fernando, P., Kumar, A.M., Williams, C.A., Wikramanayake, E., Aziz, T and Singh, S.M. 2008. Review of Human-Elephant Conflict Mitigation Measures Practiced in South Asia. AREAS Technical Report Document Submitted to World Bank. WWF – World Wide Fund for Nature. 46 p.
- Fernando, P., Wikramanayake, E., Weerakoon, D., Jayasinghe, L.K.A., Gunawardene, M. and Janaka, H.K. 2005. Perceptions and patterns of human-elephant conflict in old and new settlements in Sri Lanka: Insights for mitigation and managements. *Biodiversity and Conservation*, 14: 2465-2481.
- Fleming, P.J.S and Korn, T.J. 1989. Predation of livestock by wild dogs in eastern New South Wales. *The Australian Rangeland Journal*, 11(2): 61-66.
- Geisser, H. and Reyer, H. 2004. Efficacy of hunting, feeding and fencing to reduce crop damage by wild boars. *Journal of Wildlife Management*, 68(4): 939-946.
- Gill, R.M.A. 1992. A Review of Damage by Mammals in North Temperate Forests: 1. Deer; *Oxford Journals Forestry*, 65(2): 145-169.
- Goodrich, J.M. 2010. Human-tiger conflict: A review and call for comprehensive plans. *Integrative Zoology*, 5: 300–312.
- Gopakumar, S., Santhoshkumar, A.V. and Kunhamu, T.K. 2012. Wild boars: Is elimination the day forward. *Current Science*, 102: 14-15.
- Govind, S.K. and Jayson, E.A. 2010. Malabar giant squirrel *Ratufa indica maxima* Damages coconuts in Kerala: *Evergreen* Newsletter- 64 p, Kerala Forest Research Institute, Peechi.
- Gubbi, S. 2012. Patterns and correlates of human–elephant conflict around a south Indian reserve. *Biological Conservation*, 148(1): 88–95.
- Gusset, M., Swarner, M.J., Mponwane, I., Keletile, K. and McNutt, J.W. 2009. Humanwildlife conflict in northern Botswana: livestock predation by Endangered African wild dog *Lycaon pictus* and other carnivores. *Oryx*, 43: 67-72.
- Hafeez, S., Ashfaq, M., Khan, G.S. and Khan, Z.H. 2012. Damage inflicted by the Indian Crested Porcupine, *Hystrix indica* on Forestry and Agricultural Systems in Punjab, Pakistan. *Journal of Asian & African studies*, 47: 168-175.

- Hafeez. S., Ashfaq, M., Khan, G.S. and Khan, Z.H. 2012. Damage inflicted by the Indian crested porcupine, Hystrix indica on forestry and agricultural systems in Punjab, Pakistan. Journal of Asian and African Studies, 47: 168-175.
- Hambali, K., Ismail, A., Zulkifli, S.Z., Md-Zain, B.M. and Amir, A. 2012. Human-macaque conflict and pest behaviour of long-tailed macaques (*Macaca fascicularis*) in Kuala Selangor Nature Park. *Tropical Natural History*, 12: 189-205.
- Hedges, S. and Gunaryadi, D. 2009. Reducing human-elephant conflict: do chillies help deter elephants from entering crop fields?. *Oryx*, 44: 139-146.
- Hill, C.M. 1997. Crop-raiding by wild vertebrates: The farmer's perspective in an agricultural community in western Uganda. *International Journal of Pest Management*, 43(1): 77-84.
- Hoare, R. 2000. African elephants and humans in conflict: the outlook for co-existence. *Oryx*, 34: 34–38.
- Imam, E., Yahya, H.S.A. and Malik, I. 2002. A successful mass translocation of commensal rhesus monkeys *Macaca mulatta* in Vrindaban, India; <u>*Oryx*</u>, 36: 87-93.
- Inskip, C. and Zimmermann, A. 2009. Human-felid conflict: a review of patterns and priorities worldwide. *Oryx*, 43: 18-34.
- Jacobs, M.H., Vaske, J.J. and Roemer, J.M. 2012. Toward a mental systems approach to human relationships with wildlife: the role of emotional dispositions. *Human Dimensions of Wildlife*, 17: 4-15.
- Jayson, E.A. 1998. Studies on man-wildlife conflict in Peppara Wildlife Sanctuary and adjacent areas. KFRI Research Report No.140, Kerala Forest Research Institute, Peechi.
- Jayson, E.A. 1999. Studies on crop damage by wild animals in Kerala and evaluation of control measures. KFRI Research Report 169. Kerala Forest Research Institute, Peechi.
- Jayson, E.A. and Christopher, G. 2008. Human-elephant conflict in the southern Western Ghats: A case study from Peppara wildlife sanctuary, Kerala, India: *Indian Forester*, 1309-1325.
- Jayson, E.A. and Easa, P.S. 1997. A field guide to animal signs, KFRI, Peechi.
- Jayson, E.A. and Veeramani, A. 1995. A survey of crop damage by wild animals in Kerala. *The Indian Forester*, 121(10): 949-953.

- Jayson, E.A., Govind, S.K., and Babu, S. 2009. A case study of elephant death due to passenger trains in Kerala- Tamil Nadu border, South India. *Evergreen* Newsletter 63. KFRI, Peechi.
- Jiang, Z., <u>Zeng</u>, Y., Li, C. and Bravery, B.D. 2008. Factors affecting crop damage by wild boar and methods of mitigation in a giant panda reserve: *European Journal of Wildlife Research*, 54(4):723-728.
- Johnson, A., Vongkhamheng, C., Hedemark, M. and Saithongdam, T. 2006. Effects of human–carnivore conflict on tiger (Panthera tigris) and prey populations in Lao PDR. *Animal Conservation*, 9: 421–430.
- Jorgensen, C. J., Conley, R. H., Hamilton, R. J. and Sanders, O. T. 1978. Management of black bear depredation problems. Proceedings of the Eastern Workshop on Black Bear Management and Research, 4: 297–321.
- Joshi, R. 2010. Train accidental deaths of leopards Panthera pardus in Rajaji National Park: A population in threat. *World Journal of Zoology*, 5(3): 156-161.
- Joshi, R. and Singh, R. 2007. Co-existence of Asian Elephants (Elephas maximus) with human beings –A difficult dream to be realized: A case study from Rajaji National Park in Northern India. *Annals of Forestry*, 15(2): 369-384.
- Kannan, G. 2007. Slippery bed an effective indigenous method for preventing crop damage by elephants in Kerala. *Gajah* 27: 56 p.
- Karanth, K.K., Gopalaswamy, A.M., Defries, R. and Ballal, N. 2012. Assessing patterns of human-wildlife conflicts and compensation around a central Indian Protected Area. *PLoS ONE*, 7: 1-13.
- Karanth, K.K., Gopalaswamy, A.M., Prasad, P.K. and Dasgupta, S. 2013. Patterns of humanwildlife conflicts and compensation: Insights from Western Ghats protected areas. *Biological Conservation*, 166: 175-185.
- Kassilly, F.N., Tsingalia, H.M. and Gossow, H. 2008. Mitigating human-wildlife conflicts through wildlife fencing: A Kenyan case study. *Wildl. Biol. Pract.*, 4: 30-38.
- Kawamichi, T. 1997. Seasonal changes in the diet of Japanese giant flying squirrels in relation to reproduction. *Journal of Mammalogy* 78(1): 204-2012.
- Khan, A.A., Ahmad, M., Ahmad, S. and Rizvi, S.W.A 1992. Evaluation of the comparative efficacy of fumigants and acute poison baits against Indian crested porcupine, *Hystrix indica. Forest Ecology and Management*, 48(3): 295-303.

- Khan, A.A., Ahmad, S., Hussain, I. and Munir, S. 2000. Deterioration impact of Indian crested porcupine, *Hystrix indica*, on forestry and agricultural systems in Pakistan. *International Biodeterioration & Biodegradation*, 45(3):143-149.
- Khan, J.A, Rodgers, W.A. Johnsingh, A.J.T. and Mathur, P.K. 1994. Tree and shrub mortality and debarking by sambar *Cervus unicolor* (Kerr) in Gir after a drought in Gujarat, India, *Biological Conservation*, 68(2):149-154.
- Khan, M.M.H. 2009. Can domestic dogs save humans from tigers *Panthera tigris*?. *Oryx*, 43(1): 44-47.
- King, L. 2004. King Collar: Predator protection collars for small livestock. Carnivore Damage Prevention News: 8-9.
- King, L.E., Lawrence, A., Douglas-Hamilton, I. and Vollrath, F. 2009. Beehive fence deters crop-raiding elephants. *Afr. J. Ecol.*, 47: 131-137.
- Kioko, J., Muruthi, P., Omondi, P. and Chiyo, P.I. 2008. The performance of electric fences as elephant barriers in Amboseli, Kenya. South African Journal of Wildlife Research, 38(1): 52-58.
- Koprowski, J.L. and Nandini, R. 2008. Global hotspots and knowledge gaps for tree and flying squirrels. *Current Science*, 95(7): 851-856.
- Kumar, A. and Solanki, G.S. 2009. Cattle-carnivore conflict: A case study of Pakke Tiger Reserve in Arunachal Pradesh, India. *International Journal of Ecology & Environmental Sciences*, 35(1): 121-127.
- Kumar, H. 2012. Human-Wildlife Conflict in a degraded habitat of Lower Chambal Valley. Asian Journal of Research in Social Science & Humanities, 2(4): 193-205.
- Landa, A., Gudvangen, K., Swenson, J.E. and Roskaft, E. 1999. Factors associated with wolverine *Gulo gulo* predation on domestic sheep. *Journal of Applied Ecology*, 36: 963-973.
- Lee, P.C. and Graham, M.D. 2006. African elephants *Loxodonta africana* and humanelephant interactions: Implications for conservation. *International Zoo Yearbook*, 40(1): 9-19.
- Leimgruber, P., Gognon, J.B., Wemmer, C., Kelly, D.S., Songer, M.A. and Selig, E.R. 2003. Fragmentation of Asia's remaining wildlands: implications for Asian elephant conservation. *Animal Conservation*, 6: 347-359.
- Lemelin, R.H. 2009. Impacts of the cancellation of the spring bear hunt in Ontario, Canada. *Human–Wildlife Conflicts*, 2(2): 148–150.

- Linnell, J.D.C., Odden, J., Smith, M.E., Aanes, R. and Swenson, J.E. 1999. Large carnivores that kill livestock: do 'problem individuals' really exist?. *Wildlife Society Bulletin*, 27: 698-705.
- Loe, J. and Roskaft, E. 2004. Large carnivores and human safety: A review. Ambio, 33(6): 283-288.
- Lokemoen, J.T., Doty, H.A., Sharp, D.E. and Neaville, J.E. 1982. Electric fences to reduce mammalian predation on waterfowl nests. Wildlife Society Bulletin, 10: 318-323.
- Lyamuya, R. D. 2011. Human-carnivore conflict over livestock in the eastern Serengeti ecosystem with special emphasis on African wild dogs (*Lycaon pictus*): Norwegian University of Science and Technology: 13-18.
- Mackenzie, C.A. and Ahabyona, P. 2012. Elephants in the garden: Financial and social costs of crop raiding. *Ecological Economics*, 75: 72-82.
- Madden, F. 2004. Creating coexistence between humans and wildlife: global perspectives on local efforts to address human–wildlife conflict. *Human Dimensions of Wildlife*, 9: 247-257.
- Madhusudan, M.D. 2003. Living amidst large wildlife: livestock and crop Depredation by large mammals in the interior villages of Bhadra Tiger Reserve, South India. *Environmental Management*, 31(4): 0466-0475.
- Management plan of Peechi- Vazhani Wildlife Sanctuary (2012-2022), Kerala Forest Department.
- Manfredo, M.J. and Dayer, A.A. 2004. Concepts for exploring the social aspects of humanwildlife conflict in a global context. *Human Dimensions of Wildlife*, 9: 1-20.
- Marchal, V. and Hill, C.M. 2009. Primate crop-raiding: A study of local perceptions in Four Villages in North Sumatra, Indonesia. *Primate Conservation*, 24:107-116.
- Marker, L. and Sivamani, S. 2009. Policy for human-leopard conflict management in India. *CAT news*, 50: 23-25.
- Mech, L.D. 1995. The challenge and opportunity of recovering wolf population. *Conservation Biology*, 9: 270-278.
- Messmer, T.A. 2000. The emergence of human–wildlife conflict management: turning challenges into opportunities: Wildlife Conflict Management, Jack H. Berryman Institute, Utah State University, 5210 Old Main Hill, Logan, UT 84322-5210, USA.
- Michalski, F., Boulhosa, R.L.P., Faria, A. and Peres, C.A 2006. Human–wildlife conflicts in a fragmented Amazonian forest landscape: determinants of large felid depredation on livestock. *Animal Conservation*, 9: 179–188.

- Mishra, C. 1997. Livestock depredation by large carnivores in the Indian trans-Himalaya: conflict perceptions and conservation prospects: *Environmental Conservation*, 24 (4): 338–343.
- Mishra, C., Allen, P., Mccarthy, T., Madhusudan, M.D., Bayarjargal, A. and Prins, H.H.T. 2003. The role of incentive schemes in conserving the snow leopard (*Uncia uncia*). *Conservation Biology*, 17: 1512-1520.
- Musavi, A., Khan, J.A., Kumar, S., Khan, A., Malik, P.K., Kushwaha, S.P.S., Khati, D.S. and Sarin, G.D. 2006. A Study of tiger-human conflict in buffer zone of the Corbett Tiger Reserve: Protected area-people relationship. *International Journal of Ecology & Environmental Sciences*, 32(3): 241-257.
- Naughton-Treves, L., Grossberg, R. and Treves, A. 2003. Paying for tolerance: the impact of livestock depredation and compensation payments on rural citizen's attitudes towards wolves. *Conservation Biology*, 17: 1500-1511.
- Naughton-Treves, L., Rose, R.A. and Treves, A. 2000. Social and spatial dimensions of human-elephant conflict in Africa: a literature review and two case studies from Uganda and Cameroon. International Union for the Conservation of Nature and Natural Resources, Gland. Switzerland.
- Naughton-Treves, L., Treves, A., Chapman, C.A. and Wrangham, R.W. 1998. Temporal patterns of crop raiding by primates: linking food availability in croplands and adjacent forest. *Journal of Applied Ecology*, 35: 596-606.
- Nigam, B.C. 2002. Elephants of Jharkhand Increasing conflicts with man. *Indian Forester*, 128: 189-196.
- Nolte, D.L. 1998. Efficacy of selected repellents to deter deer browsing on conifer seedlings. *International Biodeterioration & Biodegradation*, 42(2): 101-107.
- Nyhus, P. J. and Sumianto, R.T. 2000. Crop-raiding elephants and conservation implications at Way Kambas National Park, Sumatra, Indonesia. *Oryx*, 34: 262–274.
- Nyhus, P.J. and Tilson R. 2004. Characterizing human-tiger conflict in Sumatra, Indonesia: implications for conservation. *Oryx*, 38(1): 68-74.
- Nyhus, P.J., Fischer, H., Madden, F. and Osofsky, S. 2003. Taking the bite out of wildlife damage: the challenges of wildlife compensation schemes. *Conservation in Practice*, 4: 37-40.
- O'connell-Rodwell, C.E. 2000. Seismic properties of Asian elephant (*Elephas maximus*) vocalization and locomotion. *J. Acoust. Soc. Am.*, 108: 3066-3072.

- O'Connell-Rodwell, C.E., Rodwell, T., Rice, M. and Hart, L.A. 2000. Living with the modern conservation paradigm: can agricultural communities co-exist with elephants? A five-year case study in East Caprivi, Namibia. *Biological Conservation*, 93: 381-391.
- Ogada, M.O., Woodroffe, R., Oguge, N.O. and Frank, L.G. 2003. Limiting depredation by African carnivores: the role of livestock husbandry. *Conservation Biology*, 17: 1521-1530.
- Ogra, M.V. 2008. Human–wildlife conflict and gender in protected area borderlands: A case study of costs, perceptions, and vulnerabilities from Uttarakhand (Uttaranchal), India. *Geoforum*, 39(3): 1408-1422.
- Ogra, M.V. and Badola, R. 2008. Compensating Human–Wildlife conflict in protected area communities: Ground-level perspectives from Uttarakhand, India. *Human Ecology*, 36(5): 717-729.
- Osborn, F.V. 2002. *Capsicum oleoresin* as an elephant repellent: Field trials in the communal lands of Zimbabwe. *Journal of Wildlife Management*, 66: 674-677.
- Osborn, F.V. and Parker, G.E. 2002. Community-based methods to reduce crop loss to elephants: experiments in the communal lands of Zimbabwe. *Pachyderm*, 33: 32-38.
- Osborn, F.V. and Parker, G.E. 2003. Towards an integrated approach for reducing the conflict between elephants and people: a review of current research. *Oryx*, 37(1): 1-5.
- Osei-Owusu, Y. and Bakker, L. 2008. Human-wildlife conflict: Elephant Technical Manual. Wildlife Management Working Paper (11). Food and Agriculture Organization of the United Nations, Rome. 45 p.
- Parker, G.E. and Osborn, F.V. 2006. Investigating the potential of chilli Capsicum spp. to reduce human-wildlife conflict in Zimbabwe. *Oryx*, 40(3): 343-346.
- Parshad, V.R. 1999. Rodent control in India. *Integrated Pest Management Reviews*, 4(2): 97-126.
- Patterson, B.D., Neiburger, E.J. and Kasiki, M. 2003. Tooth breakage and dental disease as causes of carnivore-human conflicts. *Journal of Mammology*, 84(1): 190-196.
- Pienkowski, M.W, Watkinson, A.R., Kerby, G., Treves, L.N., Treves, A., Chapman, C. and Wrangham, R. 1998. Temporal patterns of crop-raiding by primates: linking food availability in croplands and adjacent forest. *Journal of Applied Ecology*, 35(4): 596– 606.
- Prasad, G., Shiny, R., Reghunath, R. and Prasannakumar, V. 2011. A GIS- based spatial prediction model for Human-Elephant conflicts. *Wildl. Biol. Pract.*, 7(2): 30-40.

- Prasad, N.S. and Reddy, K.S. 2002. Man-elephant conflict and mitigation Koundinya Wildlife Sanctuary, Andhra Pradesh. *The Indian Forester*, 128: 137-144.
- Ramachandran K.K 1988. Ecology and behaviour of Malabar Giant Squirrel, *Ratufa indica maxima* (Schreber), KFRI Research Report 55. Kerala Forest Research Institute, Peechi.
- Ramesh Kumar, S. and Sathyanarayana, M.C. 1993. Crop raiding patterns in Hosur and Dharmapuri Forest Divisions, Dharmapuri District, Tamil Nadu, A week with elephants: Proceedings of the International seminar on Asian elephants. Bombay Natural History Society: 533-534.
- Romanach, S., Lindsey, P. and Woodroff, R. 2007. Determinants of attitudes towards predators in Central Kenya and suggestion for increasing tolerance in livestock dominated landscapes. *Oryx*, 41(2): 185-195.
- Rood, E.J.J., Azmi, W. and Linkie, M. 2008. Elephant crop raiding in a distributed environment: The effect of landscape clearing on elephant distribution and crop raiding patterns in the North of Aceh, Indonesia. *Gajah*, 29: 17-23.
- Roy, A.D., Nimesh Ved and Willia, A.C. 2009. Participatory elephant monitoring in South Garo Hills: efficacy and utility in a human-animal conflict scenario. *Tropical Ecology* 50(1): 163-171.
- Sarma, U.K. and Easa, P.S. 2006. Living with giants: Understanding human-elephant conflict in Maharashtra and adjoining areas. Wildlife Trust of India. 48 p.
- Schiess-Meier, M., Ramsauer, S., Gabanapelo, T. and Konig, B. 2007. Livestock predation insights from problem animal control registers in Botswana. *Journal of Wildlife Management*, 71(4): 1267-1274.
- Schley, L. and Roper, T.J. 2003. Diet of wild boar *Sus scrofa* in Western Europe, with particular reference to consumption of agricultural crops. *Mammal Review*, 33(1): 43-56.
- Schley, L., Dufrene, M., Krier, A. and Frantz, A.C. 2008. Patterns of crop damage by wild boar (Sus scrofa) in Luxembourg over a 10-year period. *European Journal of Wildlife Research*, 54(4): 589-599.
- Sekhar, N.U. 1998. Crop and livestock depredation caused by wild animals in protected areas: the case of Sariska Tiger Reserve, Rajasthan, India. *Environmental Conservation*, 25: 160-171.

- Sharma, G., Ram, C., Devilal and Rajpurohit, L.S. 2011. Study of man-monkey conflict and its management in Jodhpur, Rajasthan (India). *Journal of Evolutionary Biology Research*, 3(1): 1-3.
- Siex, K.S. and Struhsaker, T.T. 1999. Colobus monkeys and coconuts: a study of perceived human-wildlife conflicts. *Journal of Applied Ecology*, 36: 1009-1020.
- Singh, M. and Rao, R.N. 2004. Population dynamics and conservation of commensal Bonnet Macaques. *International Journal of Primatology*, 25(4): 847-859.
- Sitati, N.W., Walpole, M.J., Smith, R.J. and Williams, N.L. 2003. Predicting spatial aspects of human-elephant conflict. *Journal of Applied Ecology*, 40: 667-677.
- Sivaram, M., Ramachandran, K.K., Nair, P.V. and Jayson, E.A. 2007. Population estimation of wild elephants in the elephant reserves of Kerala State – 2007. KFRI Extension Report No. 27. Kerala Forest Research Institute, Peechi.
- Smith, G.C., Simanjorang, H.V.P., Williams, N.L. and Linkie, M. 2010. Local attitudes and perceptions toward crop-raiding by orangutans (*Pongo abelii*) and other nonhuman primates in northern Sumatra, Indonesia. *American Journal of Primatology*; 72(10): 866–876.
- Somanathan, H., Mali, S., Borges, R.M 2007. Arboreal larder-hoarding in the tropical Indian Giant squirrel (*Ratufa indica*). *Ecoscience*, 14(2): 165-169.
- Srivasthava D.C. 2000. Porcupine damage in sugarcane. *Pest management and Economic Zoology*, 8(2):185-187.
- Stahl, P. and Vandel, J.M. 2001. Factors influencing lynx depredation on sheep in France: problem individuals and habitat. *Carnivore Damage Prevention News*, 4: 6-8.
- Sukumar, R. 1985. Ecology of the Asian elephant (*Elephas maximus*) and its interaction with man in South India. Ph.D. Thesis, Vol.1. Indian Institute of Science, Bangalore.
- Sukumar, R. 1990. Ecology of the Asian elephant in southern India. II Feeding habits and crop raiding patterns. *Journal of Tropical Ecology*, 6(1): 33-53.
- Sukumar, R. 1994. Man-wildlife conflict in India. An ecological and sociological perspective. In Guha (Ed.) Social Ecology, Oxford University Press.
- Sukumar, R. 2003. The living elephants: Evolutionary ecology, behaviour and conservation. Oxford University Press. New York.
- Sukumar, R. and M. Gadgil 1988. Male-female differences in foraging on crops by Asian elephants. *Animal Behaviour*, 36(4): 1233-1235.
- Sukumar. R. 1991. The Management of large mammals in relation to male strategies and conflict with people, *Biological Conservation*, 55: 93-102.

- Sukumar. R. 1994. Wildlife-Human Conflicts in India: An Ecological and Social Perspective. Social ecology. Oxford University Press. New Delhi.
- Sushama, H.S. and Sing, M. 2008. Hunting of Indian giant squirrel (*Ratufa indica*) by the lion-tailed macaque (*Macaca silenus*) in the Western Ghats, India. *Current Science*, 95(11): 1535.
- Sutherland, W.J. 2000. The conservation handbook: Research, Management and Policy. Blackwell Science. Oxford.
- Thouless, C.R. and Sakwa, J. 1995. Shocking elephants: fences and crop raiders in Laikipia District, Kenya. *Biological Conservation*, 72: 99-107.
- Thyagaraj, N.E., Chakravarthy, A.K. and Girish, A.C. 2006. Feeding behaviour of porcupine *Hystrix indica* Kerr in coconut plantations of Western Ghats of Karnataka. Advances in Indian Entomology. *Productivity and Health*, 2: 169-176.
- Thysell, D.R., Villa, L.J., and Carey, A.B. 1997. Observations of Northern Flying Squirrel feeding behavior: use of non-truffle food items. *Northwestern Naturalis*, 78: 87-92.
- Treves, A. and Karanth, K. U. 2003. Human-carnivore conflict and perspectives on carnivore management worldwide. *Conservation Biology*, 17: 1491–1499.
- Treves, A., Jurewicz, R.R., Naughton-Treves, L., Rose, R.A., Willging, R.C. and Wydeven, A.P. 2002. Wolf depredation of domestic animals: control and compensation in Wisconsin, 1976-2000. Wildlife Society Bulletin, 30: 231-241.
- Treves, A., Naughton-Treves, L., Harper, E.K., Mladenoff, D.J., Rose, R.A., Sickley, T.A. and Wydeven, A.P. 2004. Predicting human-carnivore conflict: a spatial model derived from 25 years of data on wolf predation on livestock. *Conservation Biology*, 18(1): 114-125.
- Tuyttens, F.A.M. and Macdonald, D.W. 2000. Consequences of social perturbation for wildlife management and conservation. In Behaviour and Conservation (Eds L.M. Gosling & W.J. Sutherland), pp. 315–329. Cambridge University Press, Cambridge.
- Twehevo, M., Hill, C.M. and Obua, J. 2005. Patterns of crop raiding by primates around the primates around the Budongo Forest Reserve, Uganda. *Wildlife Biology*, 11(3): 237-247.
- Veeramani, A. and Jayson, E.A. 1995. A survey of crop damage by wild animals in Kerala. *Indian Forester*, 121: 949-953.
- Veeramani, A., Easa, P.S and Jayson, E.A. 2004. Sandal tree damage by Gaur (*Bos gaurus*) in Marayur forest range Kerala. *Journal of Tropical Forestry*, 19(1&2): 62-67.

- Veeramani, A., Easa, P.S. and Jayson, E.A. 2004. Socio-economic status of cultivators and their interface with wild animals: A case study of Marayur forest range, Kerala. *Indian Forester*, 130(5): 513-520.
- Veeramani, A., Jayson, E.A. and Easa, P.S. 1996. Man- wildlife conflict: Cattle lifting and human casualties in Kerala. *Indian Forester*, 122(10): 897-902.
- Veeramani, A; Easa, P.S; Jayson, E.A. 2004. An evaluation of crop protection methods in Kerala. J. Bombay nat. Hist. Soc., 101(2): 255-260.
- Venkataraman, A.B., Saandeep, R., Baskaran, N., Roy, M., Madhivanan, A. and Sukumar, R. 2005. Using satellite telemetry to mitigate elephant-human conflict: an experiment in northern West Bengal, India. *Current Science*, 88: 1827-1834.
- Vercauteren, K.C., Lavelle, M.J. and Hygnstrom, S. 2006. Fences and deer-damage management: A review of designs and efficacy. *Wildlife Society Bulletin*, 34(1): 191-200.
- Vercauteren, K.C., Seward, N.W., Lavelle, M.J., Fischer, J.W. and. Phillips, G.E. 2009. Deer guards and bump gates for excluding white-tailed deer from fenced resources. *Human–Wildlife Conflicts*, 3(1): 145–153.
- Vivek Menon 2008. A field guide to Indian mammals. Christopher Helm Publishers Ltd. 200 p.
- Vollrath, F. and Douglas-hamilton, I. 2002. African bees to control African elephants. *Naturwissenschaften*, 89: 508-511.
- Wam, H.K., Dokk, J.G. and Hjeljord, O. 2004. Reduced wolf attacks on sheep in Ostfold, Norway using electric fencing. Carnivore Damage Prevention News: 12-15.
- Wang, S.W. and Macdonald, D.W. 2006. Livestock predation by carnivores in Jigme Singye Wangchuck National Park, Bhutan. *Biological Conservation*, 129(4): 558-565.
- Wang, S.W., Curtis, P.D., and Lassoie, J.P. 2006. Farmer perceptions of crop damage by wildlife in Jigme Singye Wangchuck National Park, Bhutan. *Wildlife Society Bulletin*, 34(2): 359-365.
- Webb, S.L., Gee, K.L., Strickland, B.K. and DeYoung, R.W. 2009. Efficacy of a 15-strand high tensile electric fence to control white-tailed deer movements. *Wildl. Biol. Pract.*, 5: 45-57.
- Williams, A.C., Johnsingh, A.J.T. and Krausman, P.R. 2001. Elephant-human conflicts in Rajaji National Park, Northwestern India. *Wildlife Society Bulletin*, 29(4): 1097-1104.

- Wilson, C.J., Britton, A.M. and Symes, R.G. 2009. An assessment of agriculture damage caused by red deer (*Cervus elaphus* L.) and fallow deer (*Dama dama* L.) in southwest England. Wildl. Biol. Pract., 5: 104-114.
- Woodroffe, R. 2000. Predators and people: using human densities to interpret declines of large carnivores. *Animal Conservation*, 3: 165-173.
- Woodroffe, R. and Frank, L.G. 2005. Lethal control of African lions (*Panthera leo*): local and regional population impacts. *Animal Conservation*, 8: 91–8.
- World Parks Congress Recommendation. Downloaded from the Website http://cmsdata.iucn.org/downloads/recommendationen.pdf.
- Wydeven, A.P., Treves, A., Brost, B. and Wiedenhoeft, J. 2004. Characteristics of wolf packs that prey on domestic animals. In predators and people: from conflict to conservation (Eds. A.D.N. Fascione, A. Delach and M.E. Smith), pp.28-50. Island Press, Washington, D.C.
- Zhang, L. and Wang, N. 2003. An initial study on habitat conservation of Asian elephant (*Elephas maximus*), with a focus on human-elephant conflict in Simao, China. *Biological Conservation*, 112(3): 453-459.
- Zhang, L., Ma, L. and Feng, L. 2006. New challenges facing traditional nature reserves: Asian elephant (*Elephas maximus*) conservation in China. *Integrative Zoology*, 1: 179-187.
- Zhang, L., Ma, L. and Feng, L. 2006. New challenges facing traditional nature reserves: Asian elephant (Elephas maximus) conservation in China. *Integrative Zoology*, 179-187.
- Zubiri, S. C. and Switzer, D. 2004. Management of canids near people: 257-266.

7. APPENDICES

Appendix I

I Compensation details

Details of compensation due to wild life attack collected from the TCR division during the study period

Sl. No.	Details of the victims	Category	Compensation applied (Rs.)	Compensation allotted (Rs.)
1	Narayani Kareparambill house Thannipadam PO Chuvannamannu	Crop damage due to wild pig	500	-
2	Mani D/o Narayani Kareparambill house Thannipadam PO Chuvannamannu	Crop damage due to wild pig	500	-
3	Safiya w/o Mohammad Unikattukalathil House Kalapara PO Pangarapilly Village	Snake bite	40000	5000
4	Vijayan Nair Tapioca damage Kormath House Vazhani Manalithara Village Perappadam Thalappilly Taluk	Crop damage by wild pig	13 750	10 000
5	Gopalakrishnan Nair Rubber plant Puthenpurayil House Attoor Village Thalapilly Taluk	Rubber plants damaged by sambar	3250	2438
6	Mohandas Kakkattu House Viruppakka PO Thalappilly Taluk	Tapioca damage by wild pig	2000	1500
7	Hassan .P.K Cheruvayil House Enkakkad PO Wadakkancherry Thalappilly Taluk	Paddy damage by wild pig	16 380	10 000
8	Ramla w/o Usman Vaadakkal House	Human casualty due to the attack of monkey	5000	-

	8th Ward of			
	Mullurkkara Panyt.			
9	Raghavanunni	Coconut	Exact amount	
	s/o (Late) Parukutty	damage due to	not mentioned	
	Puthussery Nayaruveedu	monkey		
	Varavoor Village			
	Thalappilly Taluk			
10	Govindankutty	Coconut	Exact amount	
	s/o Madhavankutty Nair	damage by	not mentioned	
	Kizhakkekalathil House	Malabar giant		
	Thrikkanaaya	squirrel		
	Elanad Village			
	Thalapilly Taluk			
11	Jose.K.K	Cattle-lifting	Exact amount	
	Kannelil House	due to wild dog	not mentioned	
	Marathukkuzhi			
	PO. Mannamangalam			
12	Sheela	Human casualty	Exact amount	
	w/o Babu	due to the attack	not mentioned	
	Puthenpurayil house	of monkey		
	Vazhakkumpara			
	Panacherry Village			
13	Annamma	Human casualty	Exact amount	
	w/o Raju	due to the attack	not mentioned	
	Manithottathil house	of monkey		
	Vazhakkumpara			
	Panacherry Village			
14	Devu	Human casualty	Exact amount	
	m/o Saradha	due to the attack	not mentioned	
	Malayan colony	of sambar		
	Kakkinikkad			

Appendix II

Questionnaire Survey Sheet

QUESTIONNAIRE SURVEY (KFRI/552/08)	23. Type of agricultural practice
GPS:-	a. Traditional b. Transitional c. Modern
DATE :	24. If modern, why this type is used ?
TIME :	25. Do you find any advantage to modern cultivation ?a. Yes
I. DETAILS OF THE AREA :- 1.Name of the colony	b. No If yes, Why?
2.Name of Panchayat and ward :	 26. Do you use the total area for the cultivation ? a. Yes b. No If No, why ? a. Wild animals b. No time c. No person to work
3.Nature of settlement : Clustered / Spread out / Others 4. Type of nearby vegetation : MD / SEG / EG / Riverine / Others	d. Not necessary to cultivate e. Others
II. RESPONDENT'S DEMOGRAPHY :- 1. Name	27. Is there crop raiding by wild animals? a. Yes b. No
2. Age : 3. Sex :Male/Female	28. Name the wild species causing damage to crops a. Elephant b. Wild boar c. Deer d. Peafowl e. Monkeys
4. Education : LPS / UPS / HS / > SSLC / Illiterate	f. Flying squirrel g. Giant squirrel h. Porcupine i. Others
5. Occupation : Agriculture / Others / Both	29. Mode of attack and damage
6. Native / Migrated If migrated, reason for the migration	a. Coconut b. Plantain
a. Reservoir b.Epidemic c. Land facility d. Marriage e. Others	c. Rubber
7 Are you thinking to migrate from this 1	d. Areacanut
7. Are you thinking to migrate from this place again ? Yes / No	e. Tubers f. Vegetables
8. Source of fuel wood : a. Forest b. Own land c. Others	g. Paddy
9. Is there ant fuel wood usage during the monsoon : Yes / No 10. How many times you collect the fuel wood in a week ?	h. Others
a. Once b. Daily c. Two times d. Three times e. Others	30. Time of raiding behaviour
11. How much time do you spend for the collection ? a. 1-2 hrs b. 2-4 hrs c. 4-6 hrs e. Others	a. Diurnal b. Nocturnal
12. Source of drinking water : a. Well b. Stream c. Spring d. Others	31. Frequency of raiding a. Daily b. Weekly C. Occasionally
III. DETAILS ABOUT CULTIVATION :-	32. Where the animal species are coming from, ie. specific areas such as
13. Do you have own land ? a. Yes b. No	PAs to enter field or they are living in and around field ? a. Forest b. Reserve land c. Private land
	33. How do the farmers ranking of raiding species?
14. What are the crops cultivated? a. Coconut b. Plantain c. Rubber d. Arecanut e. Tubers	("most" to "least" troublesome species)
f. Vegetables g. Paddy h. Others	a. Elephant b. Wild boar c. Deer d. Peafowl e. Monkeys f. Flying squirrel g. Giant squirrel h. Porcupine i. Others
 Location of the land / farm and how long from there? a. Forest edge 	24 American International International
b. Riverinemeter / Km	34. Approximate loss in Rupees :/day/week/month/year
c. Estate	in % :%/day/week/month/year
16.Quality of the crops damaged: a. Poor b. Moderate c. Good	35. Are you aware about the compensation for crop damage ? a. Yes b. No
17. Other crops present but not damaged a. Coconut b. Plantain c. Rubber d. Arecanut e. Tubers	
f. Vegetables g. Others	36. Any compensation received for crop damage?
	a. Yes
 Parts of the plant damaged a. Root/tuber 	b. No Rs
b. Stem c. Leaves d. Flowers e.Fruits f. All	37. What are the preventive methods used against the damage and their
19. Whether neighbouring field or garden damaged a. Yes b. No	efficiency? a. Fence b. Net c. Crackers d. Tin e. Watching
20. Brief outline of the agriculture calander	IV. LIVE STOCK LIFTING -
	38. Any incidence of wild animals attacking domestic animalsa. Yesb. No
a. Time of planting	39. What are the wild animals involved in the attack?
b. Harvesting	(Victim / Prey) a. Leopard
21. Farmer's ranking of crops	b. Wild dog c. Alligator
a. Coconut b. Plantain c. Rubber d. Arecanut e. Tubers f. Vegetables g. Others	d. Elephant e. Others
22. Farmer's ranking of crops with respect to their vulnerability to crop damage by wild animals	40. Mode of attack a. Bite on neck b. Bite on other body parts c. Others
a. Coconut b. Plantain c. Rubber d. Arecanut e. Tubers	41. Any compensation is received ?
f. Vegetables g. Others	a. Yes b. No If yes, how much

42. How the livestock is maintained? a. Put in cage b. Put in room of house c. Others V. HUMAN CAUSALITY / INJURY :- 43. Is there any human causality/ injury occured? a. Yes b. No 44. What are the animals involved in the incident? (Details of victims) a. Elephant	 56. Do local communities think that they will get benefits from local wildlife? a. Yes b. No 57. According to local communities, who should be responsible for protecting crop against the activities of wildlife? a. Government b. People itself c. Others 58. Do local communities consider conservation to be an inportant issue locally and if so why? a. Yes b. No 59. Local expectations of benefits from conservation of wildlife
47. Land tenure system	60. What are the level views on how area reiding by wild enimole deal with?
 a. Pattayam b. Without pattayam c. Others 48. People's degree of dependence to agriculture for subsistence 	60. What are the local views on how crop raiding by wild animals deal with?
a. Man% b. Woman% c. Both	
50. Local beliefs and taboo systems regarding wildlife	and the second sec
a	
L NII	
 b. Nil 51. Traditional methods for controlling crop raiding a. Watch & Ward b. Line fence with bamboo or bush fence c. Fire d. Dogs e. Sound from metallic parts f. Stone wall g. Bar soap h. Reed line i. Cracker line j. Cable k. Kerosene l. Cloths m. Human dummies n. Arecanut sheaths o. Mouse trap p. Pit trap q. Deadfall trap r. Pellet bow s. Others 	
52. Local knowldege of wildlife laws and conservation issues a. Not satisfactory b. Satisfactory c. Good d. Very good e. Excellent	
53. Number of households affected locally	
54 Local perceptions of the severity of the damage a Very severe b: Severe c. Less severe d. Moderate e. Nil	Contraction of the second s
55. Do local people use wildlife resource? a. Yes b. No	
a. ies b. ivo Which one	
Why ?	